THE CORPORATION OF THE TOWN OF TILLSONBURG BY-LAW 2022-029

(Consolidated By-Laws 2022-059, 2023-030, 2023-077, and 2023-090 - November 13, 2023)

A BY-LAW TO REGULATE TRAFFIC AND THE PARKING OF MOTOR VEHICLES IN THE TOWN OF TILLSONBURG.

Contents	
Section 1: Definitions	5
Section 2: Reserved	12
Section 3: Enforcement of By-Law	12
Part 1: Traffic	12
Section 4: Erection of Control Devices	12
Section 5: Manner of Parallel Parking	13
Section 6: Manner of Angle Parking	13
Section 7: Manner of Parking on a One-Way Street	13
Section 8: No Stopping (Schedule 1)	13
Section 9: No Parking in Unposted Locations	14
Section 10: Overnight Parking (Figure 9)	15
Section 11: No Parking in Posted Locations	15
Section 12: Prohibited Parking on Specified Streets Anytime (Schedule 2)	15
Section 13: No Parking at Taxi Stands	15
Section 14: No Parking in Loading Zones (Schedule 4)	16
Section 15: No Parking in Horse Drawn Vehicles Stand	16
Section 16: Parking During Emergencies & Special Events	16
Section 17: Restricted Parking on Specified Streets (Schedule 5)	16
Section 18: Angle Parking Permitted on Specified Streets (Schedule 6)	16
Section 19: Manner of Parking Motorcycles	17
Section 20: Prohibited Turns (Schedule 7)	17
Section 21: Designated Lane Movements (Schedule 8)	17
Section 22: Obstructing Traffic	17
Section 23: Entering Highway (Schedule 9 and 10)	17

	Section 24: Funeral & Other Processions	. 18
	Section 25: One-Way Streets (Schedule 11)	. 18
	Section 26: Through Highways (Schedule 12)	. 18
	Section 27: Heavy Truck Restrictions (Schedule 13)	. 18
	Section 28: Reduced Load Limit (Schedule 14)	. 19
	Section 29: School Bus Loading Zones (Schedule 15)	. 19
	Section 30: Use of Sidewalks & Bridges	. 19
	Section 31: Coasting or Sliding	. 19
	Section 32: Motor Vehicles to be Locked	. 19
	Section 33: Pedestrian Crossovers (Schedule 16)	. 20
	Section 34: Higher & Lower Speed Limits (Schedule 17 (a) and 17 (b))	20
	Section 35: One Vehicle in Parking Space	. 20
	Section 36: No Long Vehicle Parking	. 20
	Section 37: Community Safety Zone (Figure 16)	. 20
F	Part 2: Fire Routes	. 21
	Section 38: Official Sign (Figure 5)	. 21
	Section 39: Establishment of Fire Routes	. 21
	Section 40: Fire Chiefs Order	. 21
	Section 41: Agreement with Owner of Roadway (Schedule 18)	. 21
	Section 42: Tampering with Signs	. 21
	Section 43: Conflicting Signs on Fire Route	. 21
	Section 44: Unauthorized use of Signs	. 21
	Section 45: No Parking on Fire Route	. 21
F	Part 3: On-Street Parking for the Accessible Persons	. 22
	Section 46: Parking Space for Accessible Persons (Schedule 19)	. 22
	Section 47: Display of Permit	. 22
	Section 48: Prohibitions Regarding Permits	. 22
	Section 49: Official Sign (Figure 6)	. 22
F	Part 4: Off-Street Parking for the Accessible	. 22
	Section 50: Designation of Parking Spaces	. 22
	Section 51: Parking Space for Accessible Persons	. 23

Part 5: Municipal Parking Lots	23
Section 52: Municipal Parking Lots	23
Part 6: Privately-Owned Lots	
Section 53: Privately Owned Off-Street Parking Lots (Schedule 20)	23
Part 7: Parking Permits	
Section 54: Parking Permit Fee	
Section 55: Temporary Permits (Figure 1)	24
Section 56: Designated Permits	24
Part 8: On Street Parking	24
Section 57: On Street Parking	24
Part 9: General Provisions	24
Section 58: General Penalty	24
Section 59: Illegally Parking Vehicles	25
Section 60: Impoundment & Removal	25
Section 61: Executive Acts Authorized	25
Section 62: Headings not part of By-Law	25
Section 63: Deviation from Form	25
Section 64: Conflict with the Highway Traffic Act	25
Section 65: Repeal	25
Section 66: Effective Date	25
Schedule 1: No Stopping	27
Schedule 2: Prohibited Parking on Specified Street	29
Schedule 3: No Parking at Taxi Stands	35
Schedule 4: No Parking in Loading Zones	35
Schedule 5: Restricted Parking on Specified Streets	35
Schedule 6: Angle Parking Permitted on Specified Streets	38
Schedule 7: Prohibited Turns	38
Schedule 8: Designated Lane Movements	39
Schedule 9: Designated Stop Signs	39
Schedule 10: Designated Yield Signs	53
Schedule 11: One Way Streets	54

Schedule 12: Through Highways	54
Schedule 13: Heavy Traffic Routes	57
Schedule 14: Reduced Load Limit	57
Schedule 15: School Bus Loading Zones	58
Schedule 16: Pedestrian Crossovers	58
Schedule 17 (a): Higher Speed Limits	58
Schedule 17 (b): Lower Speed Limits	59
Schedule 18: Agreement with Owner of Roadway Regarding Fire Routes	
Schedule 19: Accessible Parking Spaces	62
Schedule 20: Agreement with Owner of Private Parking Lot Regarding Prohibited I	Parking 64
Schedule 21: Parking Permit Fee	66
Schedule 22: Designated On-Street Parking	66
Schedule 23: No Heavy Trucks	66
Schedule 24: Community Safety Zone	66
Figure 1: Parking Permit	67
Figure 2: Official Map Downtown Area	68
Figure 3: Official Map Heavy Truck Routes	69
Figure 4: Official Map Reduced Load	70
Figure 5: Official Sign Fire Route	71
Figure 6: Official Sign Accessible Person's	72
Figure 7: Official Map Municipal Parking Lot	73
Figure 8: Official Sign 2 Hour Parking	74
Figure 9: Official Sign No Overnight Parking 2:00 a.m. to 6:00 a.m	75
Figure 10: Official Sign No Parking – Emergency Vehicle Parking Only	76
Figure 11: Official Sign School Bus Loading Zone	77
Figure 12: Official Sign No Parking – Loading Zone	78
Figure 13: Official Sign No Stopping	79
Figure 14: Official Sign Horse and Buggy Parking Only	80
Figure 15: Official Sign Bus Stop	81
Figure 16: Community Safety Zone Official Sign	82
Figure 17: Community Safety Zone Begins Sign	82

Figure 18: Community Safety Zone Ends Sign	82
Figure 19: Official Sign Electric Vehicle	83
9 9	

Section 1: Definitions

In this by-law, unless a contrary intention appears,

- "Abandoned or Un-plated Vehicles" means a police officer or an officer appointed for carrying out the provisions of the Highway Traffic Act who discovers a vehicle abandoned on or near a highway without valid plates.
- "Accessible Parking Space" means any parking space on a highway or parking lot designated by an authorized accessible parking sign restricting parking only to motor vehicles displaying such accessible signage regulated and prescribed by the Province of Ontario with the spaces provided by the Corporation of the Town of Tillsonburg in the absence of Provincial regulation.
- "Accessible Person" means an individual who meets the eligibility requirements issued by the Ministry of Transportation under the authority of the Highway Traffic Act.
- "Agricultural Purposes" means land where animals or birds are kept for grazing, breeding, raising, boarding, training, or for the tillage of soil, rowing, harvesting of vegetables, fruits, field crops or landscaping materials.
- "Authorized Sign" means any sign or other device erected on a Highway by authority of the Ontario Provincial Police on direction of the Council for the Town of Tillsonburg, for the purpose of regulating, warning or guiding traffic.
- "Bicycle" has the same meaning as in the Highway Traffic Act.
- **"Boulevard"** means that portion of every road allowance within the limits of the Town of Tillsonburg which is not used as a sidewalk, driveway access, traveled roadway or shoulder.
- **"Bus"** means a motor vehicle designed for carrying ten or more passengers and used for the transportation of persons.
- **"Bus Bay"** means a portion of the highway which is designed and constructed outside of the roadway adjacent to it for the purpose of stopping buses while in the act of picking up or discharging passengers.
- "Bus Stop" means a place where a municipal bus regularly stops while picking up or discharging passengers which have been designated by the Town of Tillsonburg and have been marked by signs or otherwise.

- "Bus Stop Sign" means a sign installed by the Town where the municipal bus stops to pick up or discharge passengers.
- **"By-law Enforcement Officer"** means a person duly appointed by the Corporation of the Town of Tillsonburg for the purpose of enforcing the parking provisions of this by- law.
- "Commercial Motor Vehicle" means any motor vehicle having permanently attached thereto a truck or delivery body, and includes ambulances, hearses, casket wagons, fire apparatus, motor buses and tractors used for hauling purposes on the highways.
- "Community Safety Zone" Town Council may by by-law designate a part of a highway under its jurisdiction as a community safety zone if, in the council's opinion, public safety is of special concern on that part of the highway. Further, Community Safety Zones may include roadways near schools, day care centres, playgrounds, parks, hospitals and senior citizen residences. Community Safety Zones may also be used for collision prone areas within a community.
- "Corporation" means The Corporation of the Town of Tillsonburg.
- "Council" means the Municipal Council of The Corporation of the Town of Tillsonburg.

"Crossover" means:

- i. that part of a highway at an intersection that is included within the connections of the lateral lines of the sidewalks on opposite sides of the highway measured from the curbs, or in the absence of curbs from the edges of the roadway, or
- ii. any portion of a roadway at an intersection or elsewhere distinctly indicated for pedestrian crossing by signs or by lines or other markings on the surface thereof.
- "Curb" includes the edge of the traveled portion of a street or roadway.
- "Designated Parking Space" means a parking space designated under sections 46 and 47 of this by-law for the sole use of vehicles of an accessible person;
- "Downtown Area" (See Figure 2 Attached) means that portion of the Town of Tillsonburg commencing at the intersection of the production westerly of the northerly limit of Bridge Street and the westerly limit of Rolph Street; thence southerly along the westerly limit of Rolph Street., to the production westerly of the southerly limit of Baldwin Street.; thence generally in a easterly direction to a point at the intersection of the southerly limit of Baldwin Street, and the westerly limit of Raccoon Alley; thence southerly along the westerly limit of Raccoon Alley; thence easterly along the southerly limit of London St. to a point at the intersection at the southerly limit of London St. and the westerly limit of Bidwell Street; thence generally in a southerly direction along the westerly limit of Bidwell Street., to

a point at the intersection of the westerly limit of Bidwell St., and the northwesterly limit of John Pound Road; thence from the point commencing at the intersection of the production of the southeasterly limit of John Pound Road, and the southwesterly limit of Bloomer St.; thence generally in a easterly direction along the southerly limit of Bloomer ST. to a point of the intersection of the north easterly limit of Bloomer St., and the southerly limit of Simcoe St.; thence generally in a northerly direction along the easterly limit of Tillson Avenue to the production easterly of the northern limit of Brock Street East.; thence generally in a westerly direction along the northerly limit of Brock Street East to a point at the intersection of the northerly limit of Brock St East and the easterly limit of Lisgar Avenue.; thence generally in a northerly direction along the easterly limit of Lisgar Avenue to a point at the intersection of the easterly limit of Lisgar Avenue and northerly limit of Bridge St. East; thence generally in a westerly direction along the northerly limit of Bridge St. to the point of commencement.

- **"Double Parking"** means the parking of a vehicle on any roadway, beside another vehicle which is legally parked adjacent to the curb of the roadway or edge of the roadway, so that vehicles are side by side or any part of the vehicles is side by side.
- "Driveway Access" means the portion of a street which is improved to permit the passage of vehicles between the adjacent roadway and the abutting property.
- "Electric Vehicle" means a vehicle that is propelled by one or more electric motors, using electrical energy stored in one or more rechargeable batteries or another energy storage device and is capable of being plugged into an Electric Vehicle Charging Station and includes a plug-in electric car and a plug-in hybrid car.
- "Electric Vehicle Charging Station" means any facility or equipment that is used to charge a battery or other energy storage device of an Electric Vehicle.
- "Electric Vehicle Parking Space" means a parking space designated for the use of charging Electric Vehicles as indicated by a sign set out in Figure 19 to this Bylaw.
- **"Fire Route"** shall mean any private access, route, road way, lane ramp or other means of vehicular access to, or egress from a building and it may include part of a parking lot set aside for use of emergency vehicles.
- **"Front Yard"** means within the front yard of a property in a residential zone, as defined under the Town's Zoning Bylaw.
- "Gross Weight" means the combined weight of vehicle and load.
- **"Holiday"** means a statutory holiday, namely, New Year's Day, Good Friday, Easter Sunday, Victoria Day, Canada Day, Civic Holiday, Labour Day, Thanksgiving Day, Christmas Day, Boxing Day, Family Day, and Reconciliation Day.

- "Heavy Truck" includes any heavy vehicle having a registered gross weight in excess of 4,000 kilograms, but excludes buses, fire-fighting equipment, authorized emergency vehicles, public utility vehicles and vehicles operated by the Town of Tillsonburg.
- "Highway" means the same as Street definition.
- "Identifying Marker", when used with respect to parking for accessible persons means the accessible persons parking permit issued by the Ministry of Transportation under the authority of the Highway Traffic Act.
- "Inoperative Motor Vehicle" means a motor vehicle which is without a current license plate, and current insurance, and has its fenders, hood, trunk, roof, wheels, or any part of its superstructure removed, or a motor vehicle which is in a dilapidated condition.
- "Intersection" means the area embraced within the prolongation or connection of the lateral curb lines, or if none, then of the lateral boundary lines of two or more highways which join one another at an angle, whether or not one highway crosses the other.
- "Laneway- Parking Lot" means a lane; aisle, passageway or access way intended for general traffic circulation within a parking lot, which affords a means of access for vehicles to the driveways and parking spaces.
- **"Laneway- Municipal"** means a lane, passageway, alleyway, fire lane or access way which is municipally owned, or under control of the Corporation, not intended for general traffic circulation, but which affords a means of access for vehicles behind or between properties.
- **"Loading"** means the physical activity of moving merchandise from or to a property or another vehicle and the physical activity of passengers entering or departing a vehicle.
- **"Loading Zone"** the part of a highway set apart for the exclusive purpose of parking a vehicle to load or unload same.
- "Motor Vehicle" includes an automobile, motorcycle, motor assisted bicycle unless otherwise indicated in this by-law, and any other vehicle propelled or driven otherwise than by muscular power, but does not include a street car, or other motor vehicles running only upon rails, or a motorized snow vehicle, traction engine, farm tractor, self-propelled implement of husbandry or road building machine within the meaning of the Highway Traffic Act.
- "Municipality" means the municipality of the Town of Tillsonburg.
- "Municipal Parking Lot" shall mean any parking lot owned or under control of the Corporation, improved and intended to provide vehicle parking for the public.

- "Official Sign" means a sign approved by the Ministry of Transportation.
- "One-Way Street" means a street upon which vehicular traffic is limited to movement in one direction.
- "Park" or "Parking", when prohibited, means the standing of a vehicle whether occupied or not, except when standing temporarily for the purpose of and while actually engaged in loading or unloading merchandise or passengers.
- "Parking Lot" any lands owned or leased by the Corporation, designed, maintained, regulated and enforced, for the purpose of providing public parking spaces, except a roadway, which shall have the same status as a public highway for the purpose of this bylaw.
- "Parking Meter Zone" means a part of a street designated by this by-law for parking purposes timed by parking meters.
- "Parking Space" means a portion of the surface of the roadway designated by suitable markings.

"Parking Meter" means:

- i. a device, sometimes referred to as an "individual parking meter", which indicates thereon the length of time during which a vehicle may be parked, which device has as a part thereof a receptacle for the receiving and storing of coins and a slot or place in which coins may be deposited to activate a timing mechanism to indicate the passage of the interval of time following the deposit of a coin or coins therein, the measurement of which interval is determined by the coin or coins so deposited, and which device also displays a signal when the said interval of time has elapsed; and a device. sometimes referred to as a "pay and display parking meter", which dispenses a piece of paper intended to be removed from the device and displayed by the operator of a vehicle on the interior right-hand side of the front windshield of the vehicle when parked, the paper being imprinted with a time and date beyond which the vehicle may not be parked, and which device has as a part thereof a receptacle for the receiving and storing of coins and a slot or place in which coins may be deposited to activate a mechanism to imprint a time and date on the piece of paper following the deposit of a coin or coins therein, the specific time and date being determined by the coin or coins so deposited.
- "Pedestrian Crossover" means any portion of a roadway designated by by-law of the municipality, at an intersection or elsewhere distinctly indicated for pedestrian crossing by signs on the highway and by lines or other markings on the surface of the roadway as prescribed by the regulations pursuant to the Highway Traffic Act, as amended.

- **"Person"** includes any person, firm, partnership, association, corporation, company or organization of any kind.
- "Private Property" is property other than that owned by the municipality, but shall include property owned by public authorities and local boards.
- "Private Roadway", when used with reference to a fire route, means any private road, lane, ramp or other vehicular access to or egress from a building or structure and it may include part of a parking lot.
- "Police Officer" means a member of the Ontario Provincial Police.
- "Public Parking Lot or Facility" means an off-street parking lot or other parking facility to which the public has access whether on payment of a fee or otherwise.
- "Restricted Parking Zone" means a street or part of a street designated by this by- law for the purposes of time restricted parking.
- "Road Allowance" means all allowances for roads, except in so far as they have been stopped up according to law, made by the Crown surveyors, all highways laid out or established under the authority of any statute, all roads on which public money has been expended for opening them or on which statute labour has been usually performed, all roads dedicated by the owner of the land to public use, and all alterations and deviations of and all bridges over any such allowance for highway or road.
- "Roadway" means the part of a highway that is improved, designed or ordinarily used for vehicular traffic, but does not include the shoulder, and where a highway includes two or more separate roadways, the term "roadway" refers to any one roadway separately and not to all of the roadways collectively.
- "School Bus" means a bus that is used for the transportation of:
 - i. children; or
 - ii. mentally or physically disabled people to or from a training centre that bears on the front and rear thereof the words "school bus" and on the rear thereof the words "Do not pass when signals flashing".
- **"School Vehicle"** means a vehicle that is used for the transportation of:
 - i. persons to or from school, or
 - ii. mentally or physically disabled people to or from a training centre and shall only include the following:
 - a. a school bus;
 - b. a bus; and

- c. a vehicle that is designed to carry less than ten passengers and is used for the transportation of persons and which is identified by public vehicle plates and/or school safety stickers.
- **"Shoulder"** means that portion of every street which abuts the roadway and which is designed and intended for passage or stopping of motor vehicles but which extends no more than 3.6 metres in width from the limit of the roadway.
- "Sidewalk" means any municipal walkway, or that portion of a street between the curb line or the lateral line of a roadway and the adjacent property line, primarily intended for the use of pedestrians.
- **"Stand"** means the halting of a vehicle, whether occupied or not, except for the purpose of and while actually engaged in receiving or discharging passengers.
- "Stop", when required, means the complete cessation of movement.
- "Stop" or "Stopping", when prohibited, means the halting of a vehicle, even momentarily, whether occupied or not, except when necessary to avoid conflict with other traffic or in compliance with the directions of a constable or other police officer or of a traffic control sign or signal.
- "Street", includes a common and public highway, street, avenue, parkway, driveway access, square, place, bridge, viaduct or trestle designed and intended for or used by the general public for the passage of vehicles and includes the area between the lateral property lines thereof.
- "Through Highway" means any highway or part of a highway designated as such by bylaw of the municipality and all intersecting highways are marked by a stop sign or yield sign in compliance with the regulations of the Ministry of Transportation.
- "Time" means, where any expression of time occurs or where any hour or other period of time is stated, standard time or daylight saving time, whichever is in effect in the Town of Tillsonburg pursuant to the Time Act.
- "Tow Truck" means a motor vehicle for towing or otherwise conveying vehicles, as defined in the Highway Traffic Act, whether or not any such towed or conveyed vehicle is intact or in operable condition.
- "Town Council" means the Town Council of The Corporation of The Town of Tillsonburg.
- "Tractor-trailer Unit" means the combination of a commercial motor vehicle and a trailer or semi-trailer.

"Trailer" means a vehicle that is at any time drawn upon a highway by a motor vehicle, except an implement of husbandry, a mobile home, another motor vehicle or any device or apparatus not designed to transport persons or property, temporarily drawn, propelled or moved upon such highway, and except a side car attached to a motorcycle, and shall be considered a separate vehicle and not part of the motor vehicle by which it is drawn.

"Traffic" includes pedestrians, ridden or herded animals, vehicles and other conveyances either singly or together while using any street for the purposes of travel.

"Traffic Control Device" means any sign or other device erected or placed for the purpose of guiding, directing or regulating traffic.

"Traffic Signal" means any device manually, electrically or mechanically operated for the regulation of traffic.

"Unlicensed" shall mean without a license plate attached thereto or without a validated license plate attached thereto where such license plate is required to operate the vehicle on a highway.

"U-turn" means to turn a vehicle upon a highway so as to proceed in the opposite direction.

"Vehicle" includes a motor vehicle, trailer, traction engine, farm tractor, road building machine and any vehicle drawn, propelled or driven by any kind of power, including muscular power, but does not include a motorized snow vehicle, the cars of electric or steam railways running only upon rails.

"Vehicle of an Accessible Person" means any vehicle displaying an identifying marker issued by the Province of Ontario.

Section 2: Reserved

Section 3: Enforcement of By-Law

This by-law may be enforced by a Police Officer or a municipal Law Enforcement Officer appointed by the Council.

Part 1: Traffic

Section 4: Erection of Control Devices

1. Traffic control devices for the purpose of guiding, directing and regulating traffic shall be erected as authorized by the Council.

- 2. No person shall place or exhibit any unauthorized device, sign, standard or other marking upon any street attempting or purporting to guide, direct or regulate traffic or the parking of vehicles on a street.
- 3. No unauthorized person shall give any signal or direction attempting or purporting to direct traffic unless in an emergency to direct traffic around the scene of an accident, or obstacle, excavation, debris, glass or other hazard.

Section 5: Manner of Parallel Parking

- 1. No person shall park a vehicle on any street except upon the right-hand side of the roadway, having regard for the direction in which the vehicle is required to proceed, and when parked on a roadway, the right front and rear wheels or runners of the vehicle shall be parallel to and distant not more than 0.3 metres from the right-hand edge of the roadway adjacent to which such vehicle is parked.
- 2. Subsection (1) shall not apply where angle parking is authorized by this by-law, or upon one-way streets as authorized by this by-law.

Section 6: Manner of Angle Parking

- 1. Where angle parking is permitted,
 - a) no person shall park a vehicle except within the limits defined by pavement markings; or
 - b) if no pavement markings are visible, no person shall park a vehicle except at an angle not exceeding sixty degrees with the permitted direction of travel, unless signed otherwise.
 - c) and in all cases so that the front end of the vehicle is nearest to the curb or the edge of the street.
- 2. Notwithstanding subsection (1), no person shall park a vehicle at an angle if:
 - a) the load being carried extends beyond the rear of the vehicle; or
 - b) the vehicle has attached to it a trailer as defined by the Highway Traffic Act; or
 - c) such vehicle obstructs or interferes with traffic in any way while so parked.

Section 7: Manner of Parking on a One-Way Street

- 1. Subject to subsection (2), all persons may park vehicles on both sides of a one- way street in the permitted locations and facing in the direction in which the vehicle is required to proceed.
- 2. Unless otherwise regulated, when parked on the left hand side of the roadway, determined by the permitted direction of travel, the left front and left rear wheels or runners of the vehicle shall be parallel to and distant not more than 0.3 metres from the edge of the roadway adjacent to which such vehicle is parked.

Section 8: No Stopping (Schedule 1)

1. No person shall stop a vehicle in a manner known as "double parking" or in any traffic lane other than the curb lane.

- 2. No person shall stop a vehicle or any part of a vehicle in the following locations when appropriate signs have been erected and are on display, when signs are hereby authorized:
 - a) in front of the entrance to the Town Centre Mall;
 - b) within an intersection at any time;
 - c) within 15 metres of any intersection;
 - d) as locations set out in Schedule 1
 - e) where municipal bus stops are posted within the Town
- 3. Subsection (2) does not apply to:
 - a) a school vehicle engaged in the transportation of persons when such vehicle is stopped to discharge or pick up passengers.
 - b) A municipal bus when using the designated bus stops.
- 4. No Stopping at Bus Stops (Figure 15)
 - a) When authorized signs are erected and are on display, which signs are hereby authorized, no person other than those persons operating a municipal bus of the Town of Tillsonburg shall stop a vehicle to load or unload passengers in the designated bus stop.

Section 9: No Parking in Unposted Locations

- 1. Unless otherwise permitted in this bylaw, no person shall at any time park a vehicle in any of the following places:
 - a) On or overhanging the sidewalk.
 - b) between a sidewalk and the adjacent roadway at any time;
 - c) on any boulevard at any time, except where authorized by by-law, enacted under the provisions of section 310 of the Municipal Act or a successor of that section;
 - d) on a roadway or shoulder or in front of or within I metre of a driveway or Laneway at any time;
 - e) within 9 metres of an intersection unless otherwise indicated by a sign.
 - f) within 2 metres of a fire hydrant, from a point on the curb or edge of the roadway of any fire hydrant.
 - g) on a crossover at any time;
 - h) within 6 metres of the nearest crossover at an intersection at any time;
 - i) on any street in a manner which obstructs traffic
 - j) in a position which will prevent the convenient removal of any other vehicle previously parked at anytime;
 - k) on any ramp or maneuvering area established as part of a parking arrangement under the provisions of section 310 of the Municipal Act or a successor of that section at any time;
 - I) within 15 metres of any intersection controlled by traffic signals;
 - m) in a manner to obstruct municipal Laneway.

- n) on or over a curb within a driveway.
- o) In the front yard of any residential property that is not designated as a driveway.

Section 10: Overnight Parking (Figure 9)

- 1. Overnight parking is permitted on all streets in the Town of Tillsonburg during the period of April 1st to November 14th except:
 - a) On Broadway from Bridge Street to London Street, No Parking 2 a.m. 6 a.m.
 - b) During the period of November 15th to March 31st, No Parking 2 a.m. 6 a.m. on any street.

Section 11: No Parking in Posted Locations

- No person shall park a vehicle or any part of a vehicle in the following locations when appropriate signs have been erected and are on display, which signs are hereby authorized:
 - a) in front of the entrance to ahospital;
 - b) upon that side of the street and immediately adjacent to any school property;
 - within those areas around 45 Hardy Ave. that are posted "No Parking Emergency Vehicles Only" (See Figure 10 Attached);
 - d) within the Municipal Lots of the Town of Tillsonburg.
- 2. No Parking Electric Vehicles Parking Space (Figure 19) (Schedule 25)
 - a) No person shall park a vehicle or any part of a vehicle in an Electric Vehicle
 Parking Space where such vehicle is not an Electric Vehicle.
 - b) No person shall park a vehicle or any part of a vehicle in an Electric Vehicle Parking Space where such vehicle is not connected to an Electric Vehicle Charging Station and charging.

Section 12: Prohibited Parking on Specified Streets Anytime (Schedule 2)

No person shall park a vehicle or any part of a vehicle on the streets hereinafter set out in Column 1 in Schedule 2 of this by-law, the side or sides of streets set out in the corresponding line or lines in Column 2 thereof, between the points set out in Column 3 thereof and the points set out in Column 4 thereof, during the prohibited time or times set out in Column 5 thereof, when appropriate signs have been erected and are on display, which signs are hereby authorized.

Section 13: No Parking at Taxi Stands

When authorized signs are erected and are on display, which signs are hereby authorized, no person other than those persons operating a taxi cab under a valid licence issued by the Clerk of The Corporation of the Town of Tillsonburg shall park or stop a vehicle or any part of a vehicle to load or unload passengers or merchandise on any streets set out in Schedule 3 of this by-law.

Section 14: No Parking in Loading Zones (Schedule 4)

When appropriate signs are erected and are on display, which signs are hereby authorized, no person shall park a vehicle or any part of a vehicle on any of the streets set out in Column 1 of this by-law, the side or sides of streets set out in Column 2 thereof, location or parts thereof set out in Column 3 thereof, unless such vehicles are being loaded or unloaded, and the entire vehicle is located within the designated loading zone; and the streets or portions thereof referred to in the said schedule are hereby designated as Loading Zones.

Section 15: No Parking in Horse Drawn Vehicles Stand

That motor vehicles be prohibited from parking in spaces posted for the use of horse drawn vehicles in municipal parking lots.

Section 16: Parking During Emergencies & Special Events

- 1. Notwithstanding any other provisions of this by-law to the contrary, in case of fire, a parade, an assembly of persons, a congestion of traffic, a construction project or an emergency, parking may be restricted or prohibited by the Town Council or its authorized representative or the Detachment Commander of the Ontario Provincial Police acting through police officers, and no person shall park a vehicle in contravention of such restrictions or prohibition.
- 2. For the purposes of this section, "emergency" includes a snowfall or other act of God, which hinders, restricts or prohibits movement of vehicles or pedestrians on a highway.
- 3. The declaration of an emergency and the parking restrictions or prohibitions shall be effected by a systematic broadcast on local radio and television stations in the Town of Tillsonburg and such broadcast shall be deemed to be sufficient notification of the restrictions or prohibition then in effect.

Section 17: Restricted Parking on Specified Streets (Schedule 5)

When appropriate signs have been erected and are on display which signs are hereby authorized, no person shall park a vehicle or any part of a vehicle on any of the streets set out in Column I in Schedule 5 of this by-law the side or sides of streets set out in Column 2 thereof between the streets or parts thereof set out in Column 3 and 4 thereof, and during the time or times set out in Column 5 thereof, for a longer period than provided.

Section 18: Angle Parking Permitted on Specified Streets (Schedule 6)

No person shall park a vehicle except at any angle, in a manner as described in section 18, on any of the streets set out in Column I in Schedule 6 of this by-law, on the side or sides of streets set out in Column 2 thereof, between the streets or parts thereof set out in Columns 3 and 4 thereof.

Section 19: Manner of Parking Motorcycles

- 1. No person shall park a motorcycle at more than an angle of forty-five degrees to the curb.
- 2. Where parking space is designated by markings, no more than three motorcycles shall be parked in one space.

Section 20: Prohibited Turns (Schedule 7)

- 1. Within 30 metres of an official sign designating "No-U-Turn" posted in accordance with Schedule 7 of this by-law, no driver or operator of a vehicle upon a highway shall make a U-turn.
- 2. Where an official sign forbidding a left or right turn or both has been posted in accordance with Schedule 7 of this by-law, every driver or operator of a vehicle shall obey such sign.

Section 21: Designated Lane Movements (Schedule 8)

- 1. With respect to the highways set out in Column I of Schedule 8 of this by-law which have been divided into clearly marked lanes for traffic between the limits set out in Column 2 thereof, each of the said lanes indicated in Column 3 thereof is during the times and days set out in Column 5 thereof hereby designated for traffic moving in the particular direction set out in Column 4 thereof.
- 2. Each designation made by subsection (I) of this by-law shall be effective upon the erection of official signs approved by the Ministry of Transportation indicating such designation.

Section 22: Obstructing Traffic

- No owner or operator of a motor vehicle shall obstruct a street with a motor vehicle, which becomes stalled or for any reason cannot be moved by its ordinary motive power.
- 2. Any vehicle stopped on any street shall be moved away by the owner or operator thereof at the direction of a police officer when traffic congestion, proximity to a fire or any other condition renders the removal of such vehicle expedient.
- 3. All costs and charges for removing, care and storage thereof, if any as may be incurred by the removal of a vehicle pursuant to Section 2 are lien upon the vehicle, which may be enforced in the manner provided by the Repair and Storage Liens Act R.S.0. 1980, C, 198 S. 147 (13) and amendments thereto.

Section 23: Entering Highway (Schedule 9 and 10)

1. In addition to the provisions of the Highway Traffic Act requiring stop signs at intersections on through streets, stop signs shall also be installed facing the traffic proceeding in the directions indicated in Column 2 of Schedule 9 of this by- law, at the intersecting streets set out in Column I thereof.

2. Yield signs are authorized and shall be installed facing the traffic proceeding in the directions indicated in Column 2 of Schedule 10 of this by-law, at the intersecting streets set out in Column Ithereof.

Section 24: Funeral & Other Processions

- 1. No person shall drive a vehicle so that it intersects a funeral or other authorized procession in motion except under the direction of a police officer.
- 2. All persons driving vehicles in a funeral or other procession shall drive such vehicles as near to the right-hand edge of the roadway as is practical and safe.
- 3. No parade of vehicles or persons or both shall be held on any highway within the Town of Tillsonburg without prior approval of Council or Director of Operations.

Section 25: One-Way Streets (Schedule 11)

The highways set out in Column 1 of Schedule 11 of this by-law between the limits set out in Columns 2 and 3 are hereby designated for one-way traffic only in the directions set out in Column 4.

Section 26: Through Highways (Schedule 12)

The street or parts of streets set out in Schedule 12 of this By-law, are designated and declared to be through highways but shall not include any intersecting highways where traffic signals are installed. (Figure 2 Attached)

Section 27: Heavy Truck Restrictions (Schedule 13)

- 1. In this section "prohibited street" means any street or part thereof within the Town of Tillsonburg not set forth in Schedule 13 of this by-law and upon which there are erected signs prohibiting heavy trucks. (See Figure 3 Attached.)
- 2. No person shall operate or park a heavy truck on a prohibited street.
- 3. Subsection (2) does not apply where a heavy truck is being necessarily operated in the usual conduct of business and proceeds by way of the shortest route to or from any street or part thereof set forth in Schedule 13 of this by-law.
- 4. The Town of Tillsonburg shall keep and maintain accurate maps illustrating those streets or parts thereof in Schedule 13, which maps shall be available to the public.
- 5. The Town Council is hereby authorized to cause the streets not listed in Schedule 13 to be marked with signs to prohibit their use by heavy trucks as more specifically identified in Schedule 23.
- 6. This section does not apply to heavy trucks being used for deliveries to or removals from properties being used for agricultural purposes.
- 7. No person shall on any highway park a commercial truck with a gross weight of over 4,000 kgs in a residentially zoned area of the Town of Tillsonburg as set out in the "'Zoning By-law", as amended time to time, of the Town of Tillsonburg except for the purpose of delivery or receiving goods in such an area.

Section 28: Reduced Load Limit (Schedule 14)

- The highways set out in Column I of Schedule 14 of this by-law between the limits set out in Columns 2 and 3 are restricted to a reduced load limit of a maximum weight of five (5) tones per axel for any vehicle traveling on the said highways during the period March 1 to April30 inclusive many year. (See Figure 4 Attached.)
- 2. The Town of Tillsonburg is authorized to erect such signage as is required to properly designate and identify the highways listed in Schedule 14 of this by-law as having reduced load limits during the period of time mentioned in paragraph (1) of this section.
- 3. No person shall operate a vehicle that does not comply with the reduced load limit regulations mentioned in subsection (1) of this section, on any of the highways listed in Schedule 14 of this by-law during the period of time mentioned in subsection (1) of this section.

Section 29: School Bus Loading Zones (Schedule 15)

- 1. Highways or portions thereof as set out in Column I of Schedule 15 of this by- law, on the side of the street set out in Column 2, thereof, between the parts of the streets set out in Columns 3 and the times set out in column 4 which are hereby designated as School Bus Loading Zones. (Figure 11 attached).
- 2. No person shall park a school bus or a school vehicle or any part of a school bus or a school vehicle except entirely in a School Bus Zone that has been established under subsection 29 (1) of this by-law.
- 3. No person shall stop a vehicle other than a school bus or school vehicle in a designated school bus loading zone as set out in Schedule 15.

Section 30: Use of Sidewalks & Bridges

- No person shall use any sidewalk, path or boulevard for any purpose other than
 pedestrian traffic except as specifically permitted by this by-law or for the purpose of
 crossing such sidewalk, path or boulevard to enter or leave a driveway; provided that
 this section shall not apply to vehicles used for the carriage of small children or
 invalids and vehicles approved by the Detachment Commander of the Ontario
 Provincial Police.
- 2. No person shall jump, dive or fish from any bridge, either vehicular or pedestrian, in the Town of Tillsonburg.

Section 31: Coasting or Sliding

No person shall coast or slide by the use of any hand-sleigh or toboggan on any street.

Section 32: Motor Vehicles to be Locked

1. No person driving or in charge of a motor vehicle, other than a commercial motor vehicle, shall allow the same to stand unattended unless:

- a) the doors of the vehicle are locked and its windows are closed; or
- b) the key is not in the ignition or in a readily accessible location in the vehicle, so as to prevent the operation of the vehicle by any person not authorized by the owner, driver or person in charge.

Section 33: Pedestrian Crossovers (Schedule 16)

The highways set out in Column 1 of Schedule 16 of this by-law, at the locations set out in Column 2, are hereby designated as pedestrian Crossovers.

Section 34: Higher & Lower Speed Limits (Schedule 17 (a) and 17 (b))

- 1. The highways set out in Column 1 of Schedule 17(a) of this by-law, between the limits set out in Columns 2 and 3, are hereby restricted to maximum rates of speed as set out in Column 4.
- 2. The highways set out in Column 1 of Schedule 17(b) of this bylaw, between the limits set out in Column 2 and 3, are hereby restricted to maximum rates of speed as set out in Column 4.

Section 35: One Vehicle in Parking Space

- 1. No person shall park more than one vehicle in any one parking space at any one time.
- 2. No person shall park a vehicle in a parking space that is partly or completely occupied by another vehicle.

Section 36: No Long Vehicle Parking

No person shall park any motor vehicle in excess of 6.1 meters in length in a manner that shall obstruct the movement of other vehicles.

Section 37: Community Safety Zone (Figure 16)

- Community Safety Zone signs inform drivers that they are entering a zone that the
 community has designated as an area where the safety of its children/citizens is
 paramount. Traffic related offences committed within the zone are subject to
 increased fines (many set fines are doubled such as speeding and traffic signal
 related offences).
- 2. All zones require a sign with a BEGINS tab indicating the start of the designated area and a sign with an ENDS tab indicating where the zone concludes. Additional signs may be located within the zone and are a legal requirement for zones greater than 1000 metres in length.
- 3. For zones greater than 1000 metres in length, additional Community Safety Zone signs are required within the limits of the zone. The spacing of additional signs is dependent on the designated maximum speed limit of the roadway. When the speed limit is 60 km/h or less, signs are required every 300 metres, or less. Where the speed limit is greater than 60 km/h, additional signs are required)

Part 2: Fire Routes

Section 38: Official Sign (Figure 5)

- 1. In this part "official sign" means a fire route sign in the form set out in Figure 5 of this by-law.
- 2. All fire route signs legally in place on the 26th of February 2002 in the Town of Tillsonburg shall be deemed to be official signs pursuant to this by-law.

Section 39: Establishment of Fire Routes

A private roadway along which approval has been given by the Corporation for the erection of official signs is a fire route.

Section 40: Fire Chiefs Order

If after inspection of any building, the Fire Chief of the Corporation is satisfied that, in in order to suppress and prevent the spread of fires, a fire route is warranted in respect of any building, he may serve or cause to be serviced by personal service or by prepaid registered mail to the owner of the building shown on the records of the Land Registry office, an order requiring the owner to comply with the provisions of Fire Code and I or building Code Act Regulations, and every owner shall comply with such order within sixty (60) days of the date of its service upon him or its mailing to him.

Section 41: Agreement with Owner of Roadway (Schedule 18)

The Corporation and the owner of a private roadway may enter into an agreement in the form set out in Schedule 18 of this by-law or in a development agreement pursuant to the site plan approval process providing for the designation of the roadway as a fire route.

Section 42: Tampering with Signs

No person shall move, remove or interfere with an official sign along a fire route or obstruct a view of an official sign along a fire route.

Section 43: Conflicting Signs on Fire Route

No person shall erect or maintain along a fire route any sign which may conflict or be confused with an official sign.

Section 44: Unauthorized use of Signs

No person shall erect or maintain a facsimile of an official sign along any private roadway whether a fire route or not.

Section 45: No Parking on Fire Route

No person shall park a vehicle along a fire route or so that any part of a vehicle is located within the fire route.

Part 3: On-Street Parking for the Accessible Persons

Section 46: Parking Space for Accessible Persons (Schedule 19)

- 1. Notwithstanding the provisions of this or any other by-law, no person shall park, stand, stop or leave a motor vehicle in any designated parking space set out in Schedule 19 of this by-law except a motor vehicle:
 - a) that is operated by or carries an accessible person; and
 - b) that is identified by a current original identifying marker; and
 - c) that is parked entirely within a designated parking space.

Section 47: Display of Permit

- 1. An identifying marker shall be displayed on:
 - a) the inner surface of the windshield, as close as practicable to the lower left-hand corner and as close as practicable to the left-hand side of the motor vehicle, or
 - b) the outer surface of the sun visor on the left-hand side of the motor vehicle so as to be visible through the windshield from the exterior of the car when the sun visor is in a lowered position.

Section 48: Prohibitions Regarding Permits

- 1. No person shall:
 - a) deface or alter any current original identifying marker furnished by the Ministry of Transportation:
 - b) use or permit the use of a defaced or altered current original identifying marker furnished by the Minister of Transportation;
 - use or permit the use of a current original identifying marker furnished by the Ministry of Transportation except the accessible person to whom the current original identifying marker is furnished; or a person transporting such accessible person;
 - d) without the authority of the person to whom a current original identifying marker has been issued, remove a current original identifying marker furnished by the Ministry of Transportation from a motor vehicle.

Section 49: Official Sign (Figure 6)

In this Part, "official sign" means a sign in the form set out in Figure 6 of this by-law.

Part 4: Off-Street Parking for the Accessible

Section 50: Designation of Parking Spaces

 Where in a public parking lot or facility one or more parking spaces are intended for the sole use of a vehicle of an accessible person, The Town of Tillsonburg shall identify each such parking space by erecting one or more official signs in such a

- manner that the official sign or signs shall be clearly visible to the operator of any vehicle approaching or entering such parking space.
- 2. Where the requirements of subsection (1) of this section are complied with, each such parking space is for the purposes of this by-law a designated parking space for the sole use of vehicles of accessible persons.
- 3. Notwithstanding any provision in this Part to the contrary, no designated parking space shall be located in a fire route designated under Part 2 of this by-law.

Section 51: Parking Space for Accessible Persons

No person shall park, stand, stop or leave a motor vehicle in any designated parking space except a motor vehicle that is identified by a current original identifying marker.

Part 5: Municipal Parking Lots

Section 52: Municipal Parking Lots

- Parking is permitted in the municipal parking lots set out in Figure 7, 8 with the exception of:
 - a) Figure 8 will be used to indicate a "2 HourLimit";
 - b) No Person shall park an unlicensed vehicle on a municipal parking lot;
 - c) No Person shall park an inoperable motor vehicle on a municipal parking lot;
 - d) Where there are pavement markings or designated parking spaces, no person shall park a vehicle where it is not wholly within the designated parking space;
 - e) No person shall park a vehicle so as to obstruct the passage of vehicles in a parking lot Laneway or any parking lot.
 - f) No person shall park a vehicle exceeding 2 hours where posted by sign.

Part 6: Privately-Owned Lots

Section 53: Privately Owned Off-Street Parking Lots (Schedule 20)

No person shall permit a vehicle to be parked in the same parking space in a privately- owned parking lot or other parking facility for a longer period at any one time than the maximum period allowable if any for such vehicle as prescribed by signs posted upon such lot or facility.

Part 7: Parking Permits

Section 54: Parking Permit Fee

 Parking Permits maybe applied for in situations where adequate parking is not available on the property. Issuance of permits will be granted at the discretion of the Town and will be valid for up to six (6) months. Permit fees are set out in Schedule 21 for any permits issued six (6) months after the passing of this bylaw. Permits are valid only for the vehicle and location for which they are registered and must be clearly displayed in the windshield while occupying the restricted parking site.

a) The monthly fee per vehicle is set out in Schedule 21.

Section 55: Temporary Permits (Figure 1)

- 1. Temporary Permits are available for driveway repairs and overnight guests.
 - a) In order to obtain an exemption a Temporary Parking Permit application prescribed by the Town will be completed and submitted two (2) business days prior to the required request for review.
 - b) A maximum of (5) Temporary Parking Permits are available in one calendar year per location/property.
 - c) Exemptions are conditional during the winter months beginning November 15th to March 31, and become void if snow removal and or winter road maintenance operations become necessary.
- 2. Two (2) Parking exemption passes have been given to Maple Manor Nursing Home to be distributed and issued by Maple Manor Nursing Home for a period ending October 1, 2024.

Section 56: Designated Permits

Designated On-Street Parking Permits are identified in Schedule 22.

Part 8: On Street Parking

Section 57: On Street Parking

- 1. No Person shall permit any vehicle to be parked, stand, stopped or leave a vehicle on any streets longer than 48 hours except:
 - a) Where it has been designated set out in Schedule 22.
- 2. No person shall park an inoperable motor vehicle on any street.
- 3. No person shall park an unlicensed vehicle on any street.
- 4. No person shall park a vehicle without a permit in a designated on street parking permit space as designated by Schedule 22.

Part 9: General Provisions

Section 58: General Penalty

- 1. Except where otherwise expressly provided by this by-law or the Highway Traffic Act, every person who:
 - a) contravenes any provision of this by-law; or
 - b) is the owner of a vehicle that is parked or stopped in contravention of any provision of this by-law, is guilty of an offence and on conviction is liable to any

Section 59: Illegally Parking Vehicles

- 1. Where a vehicle has been left parked, stopped or left standing in contravention of this by-law as passed, the owner of the vehicle, notwithstanding that he was not the driver of the vehicle at the time of the contravention of the by-law, is guilty of an offence and is liable to the fine prescribed for the offence unless, at the time of the offence, the vehicle was in the possession of some person other than the owner without the owner's consent.
- 2. No person shall permit any vehicle to be parked or left on municipal owned property longer than 48 hours without the authorization of the Town of Tillsonburg.

Section 60: Impoundment & Removal

A Municipal Law Enforcement Officer or Police Officer upon discovery of any motor vehicle parked or standing in contravention of the provisions of this By-Law shall cause it to be moved or taken to and placed or stored in a suitable location and all costs associated with its removal, and impoundment will be the responsibility of the registered owner of the vehicle.

Section 61: Executive Acts Authorized

The Mayor and the Administration are hereby authorized to do all things and the Mayor and the CAO are hereby authorized to execute on behalf and under the seal of the Corporation any document necessary to give effect to this by-law.

Section 62: Headings not part of By-Law

The headings in the body of this by-law form no part of the by-law but are inserted for convenience of reference only.

Section 63: Deviation from Form

Where a form or words or expressions are prescribed in any Schedule to this by-law, deviations therefrom not affecting the substance or calculated to mislead do not vitiate them.

Section 64: Conflict with the Highway Traffic Act

In the event of conflict between the provisions of this by-law and the Highway Traffic Act, the provisions of the said Act prevail.

Section 65: Repeal

That By-law 2022-011 is hereby repealed upon the effective date noted in Section 66.

Section 66: Effective Date

This By-Law shall come into force and take effect on June 1, 2022.

READ A FIRST AND SECOND TIME THIS 28th day of MARCH, 2022.

READ A THIRD AND FINAL TIME AND PASSED THIS 28th day of MARCH, 2022.

MAYOR -Stephen Molnar

CLERK - Michelle Smibert

Schedule 1: No Stopping

HIGHWAY	SIDE	FROM	то	TIME OR DAY
Cat Alley Alley PI 500 BTN Ridout St. & Brock St. & adjacent to Lot 1112 to 1118 Plan 500	Both	41 meters South of Ridout St.	Brock St.	Anytime
Allen St	East	Christie St	20m South of Christie St	Anytime
Allen St	East	Christie St	25m North of Christie St	Anytime
Allen St	West	31m South of Fernwood Dr	82m South of Fernwood Drive	Anytime
Baldwin St.	North	Rolph St.	Wilson Avenue	Anytime
Bidwell St.	West	North side of Brock St. W.	28.5 m North of Brock St. W.	Anytime
Broadway St	East	143 meters North of Ridout St E	173 meters North of Ridout St E	Anytime
Broadway	East/West	John Street	Northern Town Limits	Anytime
Brock St. E.	North/South	Harvey St.	23m west of Harvey St.	Anytime
Christie St	South	Allen St	25m East of Allen St	Anytime
Christie St	North	Allen St	23m East of Allen St	Anytime
Demeyere Ave.	Both	Concession St. East	10 m South of Concession St	Anytime
Dereham Drive	North	Quarter Town Line	Quarter Town Line	Anytime
Dereham Drive	South	Quarter Town Line	Quarter Town Line	Anytime
Frances Street	North	175 meters West of Kara Lane	181 meters West of Kara Lane	Anytime
Frances Street	North	82 meters West of Kara Lane	162 meters West of Kara Lane	Sept. 1- June 30 Mon-Fri 8am-9am 3pm-4pm
Frances Street	South	Tillson Ave.	136m West of Kara Lane	Anytime

Bv-Law 2022-029

By-Law 2022-02 HIGHWAY	SIDE	FROM	ТО	TIME OR DAY
Frances Street	South	Kara Lane	48m West of Kara Lane	Anytime
Frances Street	South	48m West of Kara Lane	136m West of Kara Lane	Sept. 1-June 30 Mon-Fri 8-9am 3-4pm
Fox Alley	East and West	Venison St W	40 meters South of Venison St W	Anytime
Harvey St.	East	Bridge St.	109m South of Bridge St.	Anytime
Harvey St.	East	15 m North of Ridout St.	86 m North of Ridout St.	Anytime
Harvey St.	West, South of Bridge St.	39.5m South of Bridge St.	41.8m South of Bridge St.	Anytime
Harvey St.	West, South of Bridge St.	67.7m South of Bridge St.	79.3m South of Bridge St.	Anytime
Harvey St.	West	Ridout St.	41 m North of Ridout	Anytime
Harvey St.	West	86 m South of Bridge St.	127 m South of Bridge St.	Anytime
Harvey St.	West	Oxford St	38 m North of Oxford St	Anytime
John Pound Road	Both	London St.	5 John Pound Road	Anytime
Kara Lane	Both Sides	Frances St	Peach St	Sept. 1- June 30 Mon-Fri 8am-9am
Kara Lane	Both Sides	Frances St	20 meters South of	Sept. 1- June 30 Mon-Fri 8am-9am
Maple Court	West	Maple Lane	Concession St. East	Anytime
Maple Lane	Both	Concession St.	Maple Court	Anytime
Oxford St.	North/South	Harvey St.	Tillson Ave.	Anytime

Bv-Law 2022-029

By-Law 2022-02 HIGHWAY	SIDE	FROM	ТО	TIME OR DAY
Park Ave.	Both	Gowrie St.	Concession St.	Anytime
Peach St	Both Sides	Kara Lane	15 meters North of Kara	Sept. 1- June 30 Mon-Fri 8am-9am
Queen St.	East	Concession St. East	49. m North of Concession St. East	Anytime
Quarter Town Line	West	Southridge Rd.	50 meters north of Southridge	Anytime
Quarter Town Line	East	Southridge Rd.	North Town Limits	Anytime
Quarter Town Line	West	Esseltine Drive	17 m North of Dereham Drive	Sept 1-Jun 30 Mon-Fri
Quarter Town Line	East	Sanders Crescent	19m North of Dereham drive	Sept 1-Jun 30 8am-9am
Ridout St. E.	North	Harvey St.	Broadway	Anytime
*Simcoe St.	Both	Tillson Ave.	West Town Line	Anytime
Southridge Rd.	South	Quarter Town Line	13A Southridge Road	Sept. 1 – June 30
Southridge Rd.	North	Quarter Town Line	29m West of Quarter Town	Anytime
Southridge Rd.	North	100m West of Quarter Town	115m West of Quarter Town	Anytime
Spruce St.	Both	Vienna Rd	300 m East of Vienna Road	Anytime
*Tillson Ave.	West	26 meters North of Elgin St.	Oxford St.	Anytime
*Tillson Ave.	West	Fifth St.	Clark St.	Anytime
*Tillson Ave.	West	Clark Street	North St.	Anytime
*Tillson Ave.	East	Simcoe St.	Concession St.	Anytime

Bv-Law 2022-029

HIGHWAY	SIDE	FROM	ТО	TIME OR DAY
*Tillson Ave.	West	Bridge St.	Train Track	Anytime
*Vienna Road	East/West	Simcoe St.	Highway #3	Anytime

^{*}County Road

Schedule 2: Prohibited Parking on Specified Street

HIGHWAY	SIDE	FROM	то	TIME OR DAY
Ball Alley	Both	Ball St.	First Alley	No Parking Anytime
Barker St.	North	Tillson Ave.	Wellington St.	No Parking Anytime
Bear St.	North	Broadway	Rolph St.	No Parking Anytime
Bell Mill Road	Both	Hwy #3	Town Limits	No Parking Anytime
Bidwell St.	East	Prospect St.	Concession St.	No Parking Anytime
Bidwell St.	Both	Prospect St.	Dead End	No Parking Anytime
Bloomer St.	Both	Oxford St.	Hydro Station	No Parking Anytime
75 Bridge Street	South	28 meters East of Queen Street	70 meters East of Queen Street	No Parking Anytime
Bridge St. East	North	Tillson Ave.	Lisgar Ave.	No Parking Anytime
Bridge St. East	South	Queen St.	Lisgar Ave.	No Parking Anytime
Bridge St. East	Both	Lisgar Ave.	Broadway	No Parking Anytime
Bridge St. West	South	Broadway	Rolph St.	No Parking Anytime
Broadway	Both	Bridge Street	John Street	No Parking Anytime
Broadway	East	21 m south of Prospect St	South Limit	No Parking Anytime

HIGHWAY	SIDE	FROM	то	TIME OR DAY
Broadway	West	Washington Grand	37.9m South of Washington Grand	No Parking Anytime
Broadway	West	21 m South of Prospect St.	South Limit	No Parking Anytime
Brock St. East	North	Maple Lane St.	Tillson Ave.	No Parking Anytime
Brock St. East	South	Harvey St.	16.9m East of Harvey St.	No Parking Anytime
Brock St. East	Both	Tillson Ave.	Lisgar Ave.	No Parking Anytime
Brock St. West	South	Bidwell St.	Dead End	No Parking Anytime
Cat Alley	Both	Brock St.	Dead End	No Parking Anytime
Concession St. E.	Both	Broadway	Tillson Ave.	No Parking Anytime
Concession St. E.	North	Tillson Avenue	67 m West of Parkwood Drive	No Parking Anytime
Concession St. E.	South	Demeyer Avenue	45 m West of centre line of Parkwood Drive	No Parking Anytime
Concession St. W.	North	Quarter Town Line	Charlotte Ave.	No Parking Anytime
Concession St. W.	Both	West Town Limits	Quarter Town Line	No Parking Anytime
Concession St. W.	Both	Broadway	Charlotte Ave.	No Parking Anytime
Raccoon Alley	Both	Concession St. W	Venison St. West	No Parking Anytime
Raccoon Alley	Both	Bridge St.	Dead End	No Parking Anytime
Coreless Lane	Both	Brock St.	Hyman St.	No Parking Anytime
Coyle Lane	Both	Tillson Ave.	Dead End	No Parking Anytime
Cranberry Road	Both	North St.	Town Limits	No Parking Anytime

HIGHWAY	SIDE	FROM	то	TIME OR DAY
Denton	Both	55 m North of	65 m South of	No Parking
Avenue		Gowrie St.	John St.	Anytime
Devonshire	Both	Broadway	Lisgar Ave.	No Parking
Ave.				Anytime
Ebert Alley	Both	Bridge St.	Dead End	No Parking
_				Anytime
Elgin St.	North	Tillson Ave.	Lisgar Ave.	No Parking
_				Anytime
Erie Court	Both	Devonshire	Dead End	No Parking
		Ave.	<u> </u>	Anytime
First Street	North	King St.	Tillson Ave.	No Parking
				Anytime
First Alley	North	Tillson St.	Ball Alley	No Parking
				Anytime
Fourth St.	South	Lisgar Ave.	Tillson Ave.	No Parking
	5 //		5 : 1 - 0: 14/	Anytime
Fox Alley	Both	Concession St.	Bridge St. W	No Parking
Fox Alloy	Both	W Lot 1B	Dead End	Anytime
Fox Alley	DOILL	LOUID	Dead End	No Parking
George St.	Both	John Pound	Top of the Hill	Anytime No Parking
George St.	DOIII	Rd.	Top of the filli	Anytime
Glendale Drive	Both	Broadway	Victoria St.	No Parking
Gleridale Drive	Dotti	Dioadway	Victoria St.	Anytime
Glendale Drive	North	Poplar St.	Victoria St.	No Parking
Olchdale Blive	North	ι οριαί οι.	Victoria Ot.	Anytime
Glendale Drive	South	Hawthorne	Parkside Drive	No Parking
Oleridale Brive	Codui	Crescent	T arkside Brive	Sept 1 – Jun 30
		Orcocont		7:30 am – 8:30 am
				2:30 pm – 3:30 pm
				Mon – Fri
Glendale Drive	South	Parkside Drive	Victoria St.	No Parking
				Anytime
Glendale Drive	South	Poplar St.	Hawthorne	No Parking
			Crescent	Anytime
Hardy Ave.	West	Lisgar Ave.	137 m South	No Parking
			on Hardy Ave.	Anytime

HIGHWAY	SIDE	FROM	то	TIME OR DAY
Hale Street	North	Raccoon Alley	Rolph St.	No Parking Anytime
Hale Street	North	Rolph St.	Valley View Lane	No Parking Anytime
Harvey Street	West	Brock St.	Ridout St.	No Parking Anytime
Harvey Street	West	London St. East	Oxford St.	No Parking Anytime
Hickory Lane	Both	Wilson Ave.	Dead End	No Parking Anytime
Hilliker Alley	Both	Elgin St.	Dead End	No Parking Anytime
Hillyndale Road	North	Potters Road	Lorriane Avenue	No Parking Anytime
Hyman St.	North	Tillson Ave.	Maple Lane	No Parking Anytime
Joseph St.	North	Tillson Ave.	Dead End	No Parking Anytime
King St.	Both	Bridge St	Fourth St.	No Parking Anytime
Lamers Court	Both	Devonshire Ave.	Dead End	No Parking Anytime
Lindsay St.	Both	Tillson Ave.	18 meters East of Tillson Ave.	No Parking Anytime
Lisgar Ave.	Both	Brock St. East	Concession St.	No Parking Anytime
Lisgar Ave.	East	Fifth St.	Van Norman Dr.	No Parking Anytime
Lisgar Ave.	West/South	Concession St.	Hardy Ave.	No Parking Anytime
Lisgar Ave.	North	50.7 m West of Van Norman Dr.	65.1 m West of Van Norman Dr.	No Parking Anytime
Lisgar Ave.	North	117.4 m West of Van Norman Dr.	131.7 m West of Van Norman Dr.	No Parking Anytime
Lisgar Ave.	North	186.5 m West of Van Norman Dr.	201 m West of Van Norman Dr.	No Parking Anytime

HIGHWAY	SIDE	FROM	то	TIME OR DAY
Lisgar Ave.	North	Devonshire Ave.	Broadway	No Parking Anytime
London St. West	South	Broadway	Dead End	No Parking Anytime
Maple Lane	Both	Hyman	Brock St. E.	No Parking Anytime
McKenzie Street	South	Harvey St.	Dead End	No Parking 9 a.m. to 6 p.m.
Neff Alley	Both	Tillson Street	Ontario St.	No Parking Anytime
Niagara St.	North	Broadway	Victoria St.	No Parking Anytime
North St. East	Both	Broadway	East Town Limits	No Parking Anytime
Old Vienna Road	Both	Simcoe St.	New Vienna Road	No Parking Anytime
Ontario St.	Both	Simcoe St.	Dead End	No Parking Anytime
Oxford St.	South	Tillson Ave.	Broadway	No Parking Anytime
Parkwood Dr.	East	Concession St.	Demeyere Ave.	No Parking Anytime
Pine St.	South	Tillson Ave.	Maple Lane	No Parking Anytime
Potters Road	East	Simcoe St.	Town Limits	No Parking Anytime
Prospect St.	South	Broadway	Bidwell St.	No Parking Anytime
PUC Alley	Both	Elgin St.	Durham St.	No Parking Anytime
Queen Street	West	36 m South of Bridge St	52 m South of Bridge Street	No Parking Anytime
Rogers St. South Alley	North & South	1 st Alley East of Tillson Avenue	East Limit of Rogers Street	No Parking Anytime
Rolph St.	West	Baldwin Street	North Side of Ridout Street	No Parking Anytime
Rolph St.	West	41.7 m North of Ridout Street	Concession St. West	No Parking Anytime

HIGHWAY	SIDE	FROM	то	TIME OR DAY
Rolph St.	East	24.9 m South of Wolf Street	66.7 m South of Wolf Street	No Parking Anytime
Rolph St.	East	North side of Wolf Street	61 m North of Wolf Street	No Parking Anytime
Rolph St.	East	27 m South of Bear Street	35.3 m South of Bear Street	No Parking Anytime
Sanders St.	South	Broadway	End	No Parking Anytime
Southridge Road	North	140 m West of Quarter Town Line	224 m West of Quarter Town Line	No Parking 8:30 am -9:15 am 3:00 pm-3:45 pm Sept – June Mon – Fri
Tulip Drive	East	Trillium Drive	Southridge Road	No Parking Anytime
Valley View Lane	Both	Hale Street South	Dead End	No Parking Anytime
Van Street	North	Old Vienna Rd	Dead End	No Parking Anytime
Van Street	South	Dead End	13 m East of Dead End	No Parking Anytime
Venison Street West	South	Rolph St	Racoon Alley	No Parking Anytime
Vienna Road	West	Old Vienna Road	Young St.	No Parking Anytime
Wabash Road	Both	Bell Mill Side Rd.	Dead End	No Parking Anytime
Washington Grand Ave.	North	Bidwell Street	27 m West of Broadway	No Parking Anytime
Washington Grand Ave.	North	Rolph Street	Dead End	No Parking Anytime
Wolf St.	North	Broadway	Rolph St.	No Parking Anytime
Woodcock Drive	West	North Street	113.5 m North of Wren Court	No Parking Anytime
Wren Court	Both	Woodcock Drive	Woodcock Drive	No Parking Anytime

Schedule 3: No Parking at Taxi Stands

HIGHWAY	SIDE	LOCATION	NO. OF SPACES	HOURS

Schedule 4: No Parking in Loading Zones

HIGHWAY	SIDE	LOCATION	TIME OR DAYS
Broadway	East	119 m to 143 meters North of Ridout Street East	15 minutes
Hardy Avenue	East	102 m to 136 m North of Sanders Street	15 minutes
Harvey St.	West	127 m South of Bridge Street to 41 m North of Ridout St.	Anytime
Lot 1A	South	Two Most East Parking Spots for North Mall Entrance	15 minutes
Lot 3A	South/East	East of Cat Alley	30 minutes
Lot 7A	East	Adjacent to Harvey Street	15 minutes
Pearl Street	South	13 m from Tillson Avenue	Anytime
Ridout Street West	South	From Bidwell Street to 32 meters West of Bidwell Street	30 minutes
Washington Grand Avenue	North	1 st space from Broadway	Anytime

Schedule 5: Restricted Parking on Specified Streets

HIGHWAY	SIDE	FROM	то	TIME OR DAY
Baldwin Street	Both	Broadway	Bidwell Street	2 hrs 9 am - 6pm except Sundays & Holidays
Bear Street	South	Rolph Street	Bidwell Street	2 hrs 9 am - 6pm except Sundays & Holidays

HIGHWAY	SIDE	FROM	то	TIME OR DAY
Bidwell Street	West	Washington Grand	28.5 m North of Brock St. W.	2 hrs 9 am - 6pm except Sundays & Holidays
Bidwell Street	West	17.7 m South of Brock Street West	Baldwin Street	2 hrs 9 am - 6pm except Sundays & Holidays
Bridge Street West	North	Broadway	Rolph Street	2 hrs 9 am - 6pm except Sundays & Holidays
Broadway	Both	London Street	Bridge Street	2 hrs 9 am - 6pm except Sundays & Holidays
Brock Street East	Both	Lisgar Avenue	Broadway	2 hrs 9 am - 6pm except Sundays & Holidays
Brock Street West	Both	Broadway	Bidwell Street	2 hrs 9 am - 6pm except Sundays & Holidays
Brock Street West	North	Bidwell Street	Rolph Street	2 hrs 9 am - 6pm except Sundays & Holidays
Harvey Street	West	London Street East	Oxford Street	2 hrs 9 am - 6pm except Sundays & Holidays
Harvey Street	East	Oxford Street	Ridout Street	2 hrs 9 am - 6pm except Sundays & Holidays
Harvey Street	West	28 m North of Oxford St.	Brock Street	2 hrs 9 am - 6pm except Sundays & Holidays
Harvey Street	West	20 m South of Bridge St.	66 m South of Bridge St.	30 minutes
Harvey Street	West	24.6 m South of Bridge St.	83.9 m South of Bridge St.	30 minutes
London Street East	Both	Oxford Street	Broadway	2 hrs 9 am - 6pm except Sundays & Holidays
London Street West	North	Broadway	Bidwell Street	2 hrs 9 am - 6pm except Sundays & Holidays
McKenzie Street	North	Harvey Street	Dead End	2 hrs 9 am - 6pm except Sundays & Holidays

HIGHWAY	SIDE	FROM	то	TIME OR DAY
Ridout Street East	South	Harvey Street	Broadway	2 hrs 9 am - 6pm except Sundays & Holidays
Ridout Street West	Both	Broadway	Bidwell Street	2 hrs 9 am - 6pm except Sundays & Holidays
Ridout Street West	North	Bidwell Street	Raccoon Alley	2 hrs 9 am - 6pm except Sundays & Holidays
Ridout Street West	South	41 m West of Bidwell Street	Raccoon Alley	2 hrs 9am -6pm except Sundays & Holidays
Rolph Street	East	Baldwin Street	Brock Street	2 hrs 9 am - 6pm except Sundays & Holidays
Rolph Street	East	Washington Grand Avenue	Venison Street	2 hrs 9 am - 6pm except Sundays & Holidays
Rolph Street	East	Wolf Street	24.9 m South of Wolf Street	2 hrs 9 am - 6pm except Sundays & Holidays
Rolph Street	East	35 m North of Bear St.	Venison St. W.	2 hrs 9 am - 6pm except Sundays & Holidays
Venison St. W.	North	Rolph St.	Bidwell St.	2 hrs 9 am - 6pm except Sundays & Holidays
Washington Grand	North	Broadway	8 Washington Grand Ave.	2 hrs 9 am - 6pm except Sundays & Holidays
Washington Grand	South	Broadway	Bidwell Street	2 hrs 9 am - 6pm except Sundays & Holidays

Schedule 6: Angle Parking Permitted on Specified Streets

HIGHWAY	SIDE	FROM	то
Bridge Street	North	Broadway	Fox Alley
Bridge Street	North	Bidwell Street	Rolph Street
Broadway	East & West	London Street	Bridge Street
Brock Street West	South	Bidwell Street	Broadway
Maple Lane	West	17 m South of Demeyere Avenue	49 m South of Demeyere Avenue
Ridout Street East	South	Harvey Street	19 Ridout Street East
Rolph Street	West	Ridout Street West	48 m North of Ridout Street West

Schedule 7: Prohibited Turns

INTERSECTION OR PORTION OF HIGHWAY	DIRECTION	TURNS PROHIBITED	TIMES OR DAYS
Broadway at John Pound Rd.	South	"U"	Anytime
Bloomer Street at John Pound Road	Westbound	Right	Anytime
Broadway at 247 Broadway	Northbound	Left	Anytime
Broadway at 200 Broadway Street	Southbound	Left	Anytime
Oxford Street @ 73 Oxford Street	Westbound	Left	Anytime
73 Oxford St. @ Oxford St. (Exiting 73 Oxford St.)	Westbound	Left	Anytime

Schedule 8: Designated Lane Movements

HIGHWAY	BETWEEN	LANE	DIRECTION	TIME OR DAYS
Broadway	Concession Street to 70 meters north	1 st lane from West curb	South & South to west	At all times
Broadway	Concession Street to 70 meters north	2 nd lane from West curb	South to East only	At all times
Broadway	Concession Street to 70 meters South	1 st lane from East curb	North and North to East	At all times
Simcoe Street	Tillson Avenue to 70 meters East	1 st lane from North curb	West to North only	At all times
Simcoe Street	Tillson Avenue to 70 meters East	2 nd lane from North curb	West only	At all times
Oxford Street	Bloomer Street to 70 meters West	1 st lane from South curb	East and East to South	At all times
Oxford Street	Bloomer Street to 70 meters West	2 nd lane from South curb	East to North only	At all times
Tillson Avenue	Oxford Street	1 st lane from West curb	South and South to West	At all times
Tillson Avenue	Oxford Street and Hyman St.	2 nd lane from West curb	South to East only	At all times

Schedule 9: Designated Stop Signs

INTERSECTION	FACING TRAFFIC
Adams Avenue at Allen Street	Eastbound on Adams Avenue
Adams Avenue at Fernwood Drive	Eastbound on Adams Avenue
Alba Avenue at Devon Court	Northbound & Southbound on Alba Avenue
Alexander Avenue at Demeyere Avenue	2-Soundbound and 1-Northbound on Alexander
	Avenue

INTERSECTION	FACING TRAFFIC
Allen Street at Glendale Drive	2-Westbound on Allen Street
Allen Street at Christie Street	Northbound & Southbound on Allen Street
Alley 1 (unnamed) Queen St.	Westbound on (unnamed) Alley at Queen Street.
Alley (unnamed) at King St	Eastbound on Alley (unnamed at King St.
Alley (unnamed) at Gowrie St. E	Northbound and Southbound on Gowrie St. E
Alley (unnamed) at Denton Avenue	Northbound on Alley (unnamed) at Denton Avenue
Alley (unnamed) at Third Street	Southbound on Alley (unnamed) at Third Street
Alley (unnamed) at Fourth Street	Northbound on Alley (unnamed) at Fourth Street
Alley (unnamed) at Rodgers Street (west access)	Northbound on Alley (unnamed) at Rodgers Street
Alley (unnamed) at Rodgers Street (east access)	Northbound on Alley (unnamed) at Rodgers Street
Alley (unnamed) at Pearl Street	Northbound on Alley (unnamed) at Pearl Street
Alley (unnamed) at Pearl Street	Northbound on Alley (unnamed) at Pear Street
Alley (unnamed) at Pine Street	Southbound on Alley (unnamed) at Pine Street
Alley (unnamed) at Pine Street	Southbound on Alley (unnamed) at Pine Street
Alley (unnamed) at Rolph Street	Westbound on Alley (unnamed) at Rolph Street
Alley (unnamed) at Raccoon Alley	Eastbound on Alley (unnamed) at Raccoon Alley
Alley (unnamed) at McKenzie Street	Westbound on Alley (unnamed) at McKenzie Street
Andover Avenue at Glendale Drive	Northbound on Andover Avenue
Andover Avenue at Glenridge Road	Southbound on Andover Avenue
Ann Street at Concession Street	Southbound on Ann Street
Ann Street at Victoria Street	Westbound on Ann Street
Arbor Lane at Parkwood Drive	Eastbound on Arbor Lane
Arbor Lane at Alexander Avenue	Westbound on Arbor Lane
Argyle Street at Quarter Town Line	Westbound on Argyle Street
Argyle Street at Gibson Drive	Eastbound on Argyle Street
Armstrong Drive at Wilson Avenue	Eastbound and Northbound on Armstrong Drive
Arnold Street at Denrich Avenue	Eastbound on Arnold Street
Arnold Street at Sanders Crescent	Southbound on Arnold Street
Balazs Court at Wilson Avenue	Westbound on Balazs Court
Baldwin Street at Weston Drive	Northbound on Baldwin Street
Baldwin Street at Quarter Town Line	Eastbound and Westbound on Quarter Town Line
Ball Alley at Ball Street	Northbound and Southbound on Ball Alley
Ball Alley at Cedar Street	Northbound on Ball Alley
Ball Alley at Oak Street	Southbound on Ball Alley
Ball Alley at Ontario Street	Northbound and Southbound on Ontario St.
Ball Alley at Pine Avenue	Northbound & Southbound on Ball Alley

INTERSECTION	FACING TRAFFIC
Ball Street at Duncan Street	Northbound & Southbound on Ball Street
Ball Street at Lincoln Street	Northbound & Southbound on Ball Street
Ball Street at Simcoe Street	Northbound on Ball Street
Ball Street at Town Line Road	Southbound on Ball Street
Barker Street at Magnolia Drive	Southbound on Barker Street
Barker Street at Tillson Avenue	Westbound on Barker Street
Bear Street at Broadway	Eastbound on Bear Street
Bear Street at Rolph Street	Westbound on Bear Street
Beckett Boulevard at North Street	Southbound on Beckett Boulevard
Beckett Boulevard at Cranberry Road	Westbound on Beckett Boulevard
Beech Boulevard at Quarter Town Line	Eastbound on Beech Boulevard
Beech Boulevard at Concession St. W	Southbound on Beech Boulevard
Belfast Circle at Gibson Drive	Southbound on Belfast Circle
Belmont Avenue at Allen St.	Eastbound on Belmont Avenue
Belmont Avenue at Lyndale Road	Westbound on Belmont Avenue
Beretta Street at Harvest Avenue	Westbound on Beretta Street
Beth Court at Trottier Drive	Westbound on Beth Court
Bidwell Street at Baldwin Street	Northbound & Southbound on Bidwell St.
Bidwell Street at Bear Street	Northbound & Southbound on Bidwell St.
Bidwell Street at Concession Street	Northbound on Bidwell St.
Bidwell Street at Ridout St.	Northbound & Southbound on Bidwell St.
Bidwell Street atWashington Grand	Northbound & Southbound on Bidwell St.
Birch Drive at Hillyndale Drive	Southbound & Westbound on Birch Drive
Birdyway Drive at Beech Blvd.	Southbound of Birdyway Drive
Bloomer Street at John Pound Road	Southbound on Bloomer St.
Bond Street at Wellington St.	Eastbound on Bond St.
Bond Street at Tillson Avenue	Westbound on Bond St.
Borden Crescent at John Pound Road	Eastbound on Borden Crescent
Brad Avenue at James Avenue	Northbound on Brad Avenue
Brad Avenue at North Street	Southbound on Brad Avenue
Brasher Drive at Wilson Avenue	Eastbound & Southbound on Brasher Dr.
Braun Avenue at North Street East	Southbound on Braun Avenue
Bridle Path at Baldwin Street	Northbound on Bridle Path
Bridge Street at Bidwell St.	Eastbound & Westbound on Bridge St.
Bridge Street East at Lisgar Avenue	Westbound on Bridge St.
Bridge Street at Rolph Street	Westbound on Bridge St.
Bridge Street at Tillson Avenue	Eastbound on Bridge St.
Broadway at John Pound Road	Northbound on Broadway
Brock Street at Bidwell Street	Eastbound & Westbound on Brock St.
Brock Street at Harvey St.	Eastbound & Westbound on Brock St.
Brookside Lane at Allen St.	Southbound on Brookside Lane
Brookside Lane at Glendale Drive	Southbound on Brookside Lane

INTERSECTION	FACING TRAFFIC
Burdock Court at Goldenrod Drive	Westbound on Burdock Court
Camdon Court at Glendale Drive	2-Westbound on Camdon Court
Canary Street at Braun Street	Eastbound on Canary Street
Canary Street at Tanager Drive	Westbound on Canary Street
Cardinal Court at Owl Drive	Southbound on Cardinal Court
Carolina Street at Allen Street	Westbound on Carolina St.
Carolina Street at Broadway	Eastbound on Carolina St.
Cat Alley at Brock Street	Northbound & Southbound on Cat Alley
Cat Alley at London Street	Southbound & Northbound on Cat Alley
Cat Alley at Oxford Street	Northbound & Southbound on Cat Alley
Cat Alley at Ridout Street East	Northbound on Cat Alley
Catalpa Court at Beech Blvd.	Northbound on Catalpa Court
Cedar Street at Spruce Street	Southbound on Cedar St.
Cedar Street at Town Line Road	Northbound & Southbound on Cedar St.
Cedar Street at Lincoln Street	Northbound & Southbound on Cedar St.
Cedar Street at Simcoe Street	Northbound on Cedar St.
Centennial Avenue at Devonshire Avenue	Westbound on Centennial Avenue
Centennial Avenue at VanNorman Drive	Eastbound on Centennial Avenue
Charles Street at Tillson Avenue	Westbound on Charles St.
Charlotte Avenue at Concession Street	Northbound on Charlotte Avenue
Charlotte Avenue at Dereham Drive	Southbound on Charlotte Avenue
Christie Street at Broadway	Eastbound on Christie St.
Christie Street at Allen Street	Westbound on Christie St.
Christopher Court at Alexander Avenue	Westbound on Christopher Court
Clarence Street at Charlotte Avenue	Westbound on Clarence St.
Clarke Street at Tillson Avenue	Eastbound & Westbound on Clarke St.
Clear Valley Drive at Wilson Avenue	Westbound on Clear Valley Drive
Clearview Drive at Bayham Drive	Westbound on Clearview Drive
Clearview Drive at Highway #3	Southbound on Clearview Drive
Colin Avenue at Trottier Drive	Eastbound on Colin Avenue
Collin Avenue (East Leg) at Collin	Northbound on Collin Avenue
Avenue	
Concession Street at Lisgar Avenue	Eastbound &Westbound on Concession St.
Concession Street at Maple Lane	Eastbound &Westbound on Concession St.
Concession Street West at Quarter Town Line	Eastbound & Westbound on Concession St.
	West
Raccoon Alley at Baldwin Street	Northbound & Southbound on Raccoon Alley
Raccoon Alley at Bear Street	Northbound & Southbound on Raccoon Alley
Raccoon Alley at Bridge Street	Northbound on Raccoon Alley
Raccoon Alley at Brock Street West	Northbound & Southbound on Raccoon Alley
Raccoon Alley at Concession Street West	Northbound on Raccoon Alley
Raccoon Alley at Hale Street	Northbound on Raccoon Alley

INTERSECTION	FACING TRAFFIC
Raccoon Alley at London Street West	Northbound & Southbound on Raccoon Alley
Raccoon Alley at Ridout Street West	Northbound & Southbound on Raccoon Alley
Raccoon Alley at Venison Street	Northbound & Southbound on Raccoon Alley
Raccoon Alley at Washington Grand Avenue	Northbound & Southbound on Raccoon Alley
Raccoon Alley at Wolf Street	Northbound & Southbound on Raccoon Alley
Coreless Lane at Brock Street West	Northbound on Coreless Lane
Coreless Lane at Hyman Street	Southbound on Coreless Lane
Coulthard Street at Livingston Drive	Southbound on Coulthard Street
Coulthard Street at North Street East	Northbound on Coulthard Street
Coyle Lane at Tillson Avenue	Westbound on Coyle Lane
Craig Street on Allen Street	Northbound on Craig Street
Craig Street at Glendale	Southbound on Craig Street
Cranberry Road at North Street	Southbound on Cranberry Road
Crocus Avenue at Dogwood Avenue	Eastbound on Crocus Avenue
Curren Crescent at Livingston Drive	Southbound on Curren Crescent (East)
Curren Crescent at Livingston Drive	Southbound on Curren Crescent (West)
Delevan Crescent at Lisgar Avenue	Eastbound on Delevan Crescent
Demeyere Avenue at Concession Street East	Northbound on Demeyere Avenue
Demeyere Avenue at Maple Lane	Westbound on Demeyere Avenue
Denis Court at Lady Avenue	Eastbound on Denis Court
Denrich Avenue Dereham Drive	Northbound & Southbound on Denrich Ave.
Denrich Avenue at Sanders Crescent	Northbound and Southbound on Denrich Avenue
Denrich Avenue at Wilson Avenue	Westbound on Denrich Avenue
Denrich Avenue at Clarence Street	Northbound on Denrich Avenue
Denton Avenue at Gowrie Street	Northbound & Southbound on Denton Avenue
Denton Avenue at John Street	Northbound on Denton
Denton Avenue at Park Avenue	Eastbound on Denton Avenue
Dereham Drive at Wilson Avenue	Eastbound on Dereham Drive
Dereham Drive at Quarter Town Line	Westbound on Dereham Drive
Devon Court at Devonshire Avenue	Northbound on Devon Court
Devon Court at Lisgar Avenue	Eastbound on Devon Court
Devonshire Avenue at Broadway	Westbound on Devonshire Avenue
Devonshire Avenue at Lisgar Avenue	Southbound on Devonshire Avenue
Dogwood Drive at Trillium Drive	Southbound on Dogwood Drive
Duncan Street at Goshen Street	Eastbound on Duncan Street
Duncan Street at Tillson Street	Westbound on Duncan Street
Durham Street at Lisgar Avenue	Westbound on Durham Street

INTERSECTION	FACING TRAFFIC
Durham Street at Tillson Avenue	Eastbound on Durham Street
Earle Street at Cedar Street	Westbound on Earle Street
Earle Street at Tillson Avenue	Eastbound on Earle Street
Ebert Alley at Bridge Street	Northbound on Ebert Alley
Ebert Alley at Brock Street East	Northbound & Southbound on Ebert Alley
Ebert Alley at Durham Street	Northbound & Southbound on Ebert Alley
Ebert Alley at Elgin Street	Northbound & Southbound on Ebert Alley
Eden Place at Andover Avenue	Eastbound on Eden Avenue
Edgewood Drive at Brock Street	Northbound on Edgewood Drive
Edwin Crescent at Wilson Avenue	Eastbound on Edwin Crescent
Edwin Crescent at Edwin Crescent	Southbound on Edwin Crescent
Eleanor Court at Potters Road	Eastbound on Eleanor Court
Elgin Street at Lisgar Avenue	Westbound on Elgin Street
Elgin Street at Tillson Avenue	Eastbound on Elgin Street
Elm Street at Cedar Street	Eastbound & Westbound on Elm Street
Elm Street at Lincoln Street	Southbound on Elm Street
Erie Court at Devonshire Avenue	Southbound on Erie Court
Esseltine Drive at Quarter Town Line	Eastbound on Esseltine Drive
Evergreen Court at Victoria Way	Northbound on Evergreen Court
Fairfield Crescent at Parkwood Drive	Southbound & Westbound on Fairfield Crescent
Fairs Crescent at Baldwin Street	Westbound on Fairs Crescent
Fairs Crescent at Fairs Crescent	Northbound on Fairs Crescent
Fairview Street at Quarter Town Line	Westbound on Fairview Street
Fairway Hills Boulevard at Quarter Town Line Road	Eastbound on Fairway Hills Boulevard
Falcon Road at North Street	Southbound on Falcon Road
Falcon Road at Tanager Drive	Northbound on Falcon Road
Fernwood Drive at Allen Street	Northbound & Southbound on Fernwood Drive
First Alley at Tillson Street	Westbound on First Alley
Fifth Street at Lisgar Avenue	Westbound on Fifth Street
Fifth Street at Tillson Avenue	Eastbound on Fifth Street
First Street at Tillson Avenue	Eastbound on First Street
First Street at King Street	Westbound on First Street
First Street at Queen Street	Westbound & Eastbound on First Street
First Street at Lisgar Avenue	Westbound on First Street
Forest Glenn Court at Trottier Drive	Westbound on Forest Glenn Court
Fourth Street at Lisgar Avenue	Eastbound &Westbound on Fourth Street
Fourth Street at Tillson Avenue	Eastbound on Fourth Street
Fox Alley at Baldwin Street	Northbound & Southbound on Fox Alley
Fox Alley at Bear Street	Northbound & Southbound on Fox Alley

INTERSECTION	FACING TRAFFIC
Fox Alley at Brock Street West	Northbound & Southbound on Fox Alley
Fox Alley at Concession Street West	Northbound on Fox Alley
Fox Alley at London Street West	Northbound & Southbound on Fox Alley
Fox Alley at Prospect Street	Northbound & Southbound on Fox Alley
Fox Alley at Ridout Street West	Northbound & Southbound on Fox Alley
Fox Alley at Venison Street West	Southbound on Fox Alley
Fox Alley at Washington Grand Avenue	Southbound on Fox Alley
Fox Alley at Wolf Street	Northbound & Southbound on Fox Alley
Frances Street at Kara Lane	Eastbound on Frances Street
Frances Street at Tillson Avenue	Westbound on Frances Street
Frank Street at Concession Street	Northbound on Frank Street
Frank Street at Delevan Crescent	Southbound on Frank Street
Frank Street at Fourth Street	Northbound on Frank Street
Frank Street at Lisgar Avenue	Eastbound on Frank Street
Frank Street at Second Street	Northbound & Southbound on Frank St
Frank Street at Third Street	Northbound & Southbound on Frank St
George Street at John Pound Road	Eastbound on George Street
Gibson Drive at Quarter Town Line	Westbound on Gibson Drive
Glendale Drive at Broadway	Eastbound on Glendale Drive
Glendale Drive at Quarter Town Line	Westbound on Glendale Drive
Glendale Drive at Quarter Town Line	Eastbound on Glendale Drive
Glendale Drive at McGuire Crescent	Westbound on Glendale Drive
(West Lag)	
Glenridge Road at Glendale Drive	Eastbound on Glenridge Road
Glenridge Road at Andover Avenue	Eastbound on Andover Avenue
Goldenrod Drive at Baldwin Street	Northbound on Goldenrod Drive
Goldenrod Drive at Ridge Boulevard	Southbound on Goldenrod Drive
Goshen Street at Simcoe Street	Northbound on Goshen Street
Gowrie Street at Ann Street	Westbound on Gowrie Street
Gowrie Street at Broadway	Eastbound & Westbound on Gowrie Street
Gowrie Street at Park Avenue	Eastbound on Gowrie Street
Greeneagle Drive at Birdyway Drive	Westbound on Greeneagle Drive
Greeneagle Drive at Fairway Hills Blvd.	Northbound on Greeneagle Drive
Gyulveszi Park at Barker Street	Southbound on Gyulveszi Park
Gyulveszi Park at Wellington Street	Westbound on Gyulveszi Park
Hale Street at Raccoon Alley	Eastbound on Hale Street
Hale Street at Rolph Street	Eastbound & Westbound on Hale Street
Hampton Court at Gibson Drive Court	Southbound on Hampton
Hardy Avenue at Hardy Avenue	Eastbound &Westbound & Southbound on
	Hardy Avenue
Hardy Avenue at John Street	Southbound on Hardy Avenue
Hardy Avenue at Lisgar Avenue	Northbound on Hardy Avenue

INTERSECTION	FACING TRAFFIC
Hardy Avenue at Sanders Street	Northbound & Southbound on Hardy Avenue
Harris Street at King Street	Eastbound on Harris Street
Harris Street at Lisgar Avenue	Westbound on Harris Street
Harvest Avenue at West Town Line	Eastbound on Harvest Avenue
Harvest Avenue at Potters Road	Northbound on Harvest Avenue
Harvey Street at Bridge Street	Northbound on Harvey Street
Harvey Street at Brock Street	Northbound & Southbound on Harvey Street
Harvey Street at London Street	Southbound on Harvey Street
Harvey Street at Oxford Street	Northbound & Southbound on Harvey Street
Harvey Street at Lot 7A	Northbound & Southbound on Harvey Street
Harwood Street at Harvest Avenue	Westbound on Harwood Street
Harwood Street at Seaton Crescent	Eastbound on Harwood Street
Hawkins Crescent at Wilson Avenue	Eastbound on Hawkins Crescent
Hawkins Crescent at Hawkins Crescent	Southbound on Hawkins Crescent
Hawthorne Crescent at Glendale Drive	Northbound on Hawthorne Crescent
Hawthorne Crescent at Parkside Drive	Eastbound on Hawthorne Crescent
Herford Street at North Street	Northbound on Herford Street
Herford Street at Wellington Street	Westbound on Herford Street
Hickory Lane at Holland Gate	Eastbound & Westbound on Hickory Lane
Hickory Lane at Wilson Avenue	Westbound on Hickory Lane
Highland Drive at Hillyndale Road	Northbound on Highland Drive
Hilldrop Crescent at James Avenue	Southbound on Hilldrop Crescent
Hilldrop Crescent atWoodland Crescent	Northbound on Hilldrop Crescent
Hilliker Alley at Durham Street	Northbound & Southbound on Hilliker Alley
Hilliker Alley at Elgin Street	Southbound on Hilliker Alley
Hillside Drive at Birch Drive	Eastbound on Hillside Drive
Hillside Drive at Hillyndale Road	Westbound on Hillside Drive
Hillyndale Road at Potters Road	Eastbound on Hillyndale Road
Hogarth Drive at Esseltine Drive	Northbound on Hogarth Drive
Hogarth Drive at Weston Drive	2-Westbound on Hogarth Drive
Hogarth Drive at Weston Drive	Eastbound on Hogarth Drive
Holland Gate at Baldwin Street	Southbound on Holland Gate
Holland Gate at Clear Valley Drive	Northbound on Holland Gate
Hollier Drive at Hogarth Drive	Northbound on Hollier Drive
Hollier Drive at Weston Drive	Eastbound on Hollier Drive
Howe Avenue at Denrich Avenue	Northbound on Howe Avenue
Howe Avenue at Segal Drive	Southbound on Howe
5 * • •	Avenue
Howe Avenue at Trottier Drive	Northbound on Howe
	Avenue
Hurley Avenue at Wilson Avenue	Northbound on Hurley Avenue

Huntler Crescent at Windemere Avenue Huntley Avenue at Livingston Drive Huntley Avenue at Livingston Drive Southbound on Huntley Avenue Huntley Avenue at Rorth Street East Hurley Avenue at Clarence Street Hurley Avenue at Clarence Street Hyman Street at Tillson Avenue Jackson Court at Wilson Avenue James Avenue at North Street Jackson Court at Wilson Avenue James Avenue at North Street James Avenue at Woodland Crescent James Avenue at Woodland Crescent James Avenue at Woodland Crescent James Street at Lowrie Crescent James Street at Parkdale Drive Jane Street at Parkdale Drive Jane Street at Hand Street Jane Street at Broadway John Street at Reynolds Drive John Street at Reynolds Drive Johns Street at Reynolds Drive Johns Street at Reynolds Drive Jones Crescent at Westbound on John Street Jones Crescent at Weston Drive Joseph Street at Maple Lane Judy Avenue at Trottier Drive Judy Avenue at Trottier Drive Judy Avenue at Segal Drive Kara Lane at Kara Lane Kamps Crescent at Denrich Avenue Keba Crescent at Braun Avenue Keba Crescent at Braun Avenue Keba Crescent at Brok Street King Street at Brok Street King Street at Drive Southbound on Ming Street King Street at Drive Southbound on Sing Street King Street at Bride Street King Street at Drive Southbound on Sing Street King Street at Bride Street King Street at Bride Street King Street at Drive Southbound on King Street King Street at Drive Street King Street at Drive Southbound on King Street King Street at Drive Street King Street at Concession Street King Street at Drive Street King Street at Dri	INTERSECTION	FACING TRAFFIC
Huntley Avenue at North Street East Hurley Avenue at Clarence Street Hurley Avenue at Clarence Street Hurley Avenue at Clarence Street Hyman Street at Tillson Avenue James Avenue at North Street James Avenue at North Street James Avenue at Woodland Crescent James Street at Lowrie Crescent Jane Street at Lowrie Crescent Jane Street at Parkdale Drive Jane Street at Parkdale Drive John Street at Broadway John Street at Broadway John Street at Reynolds Drive John Street at Reynolds Drive John Street at Meston Drive John Street at Manue John Street at Manue John Street at Manue John Street at Manue John Street at Meston Drive John Street at Manue John Street at Meston Drive John Street at Tillson Avenue Westbound on John Street John Street at Meston John Street John Street at Tottler Drive Northbound on John Street Westbound on John Street Westbound on John Street Keba Crescent at Keba Crescent Keba Crescent at Braun Avenue Eastbound on King Street King Street at Broith Street Northbound & Southbound on King Street King Street at Durham Street Northbound & Southbound on King Street Northbound & Southbound on King Street Northbound & Southbound on King Street Northbound & Southbound on Land Avenue Landy Avenue at Ridge Boulevard Southbound on Land Avenue Landy Land Avenue Landy Land Avenue	Hunter Crescent at Windemere Avenue	Northbound & Southbound on Hunter Crescent
Hurley Avenue at Clarence Street Hyman Street at Tillson Avenue Jackson Court at Wilson Avenue James Avenue at North Street James Avenue at Quarter Town Line James Avenue at Quarter Town Line James Avenue at Woodland Crescent James Avenue at Woodland Crescent James Street at Lowrie Crescent Jane Street at Lowrie Crescent Jane Street at Parkdale Drive Jean Ferrie Court John Pound Road at Highway #3 John Street at Broadway John Street at Broadway John Street at Jones Crescent Jones Crescent at Westbound on John Street Jones Crescent at Westbound on John Street Jones Crescent at Weston Drive Joseph Street at Tillson Avenue Judy Avenue at Trottier Drive Judy Avenue at Trottier Drive Judy Avenue at Segal Drive Kara Lane at Kara Lane Kamps Crescent at Benrich Avenue Keba Crescent at Broak Crescent Keba Crescent at Broak Street Kong Street at Brock Street King Street at Elijin Street Northbound on John Street Westbound & Eastbound on Joseph St. Westbound & Eastbound on Joseph St. Westbound on Joseph Street Westbound on Joseph Street Westbound on Judy Avenue Westbound on Judy Avenue Westbound on Judy Avenue Westbound on Fara Lane Kamps Crescent at Benrich Avenue Westbound and Southbound on Kamps Crescent Keba Crescent at Braun Avenue Eastbound on Keba Crescent Keba Crescent at Braun Avenue Eastbound on King Street King Street at Bridge Street Northbound & Southbound on King Street King Street at Elgin Street Northbound & Southbound on King Street Northbound & Southbound on King Street Northbound & Southbound on King Street Northbound & Southbound on Landy Avenue Landy Avenue at Baldwin Street Northbound on Landy Avenue Landy Avenue at Baldwin Street Northbound on Landy Avenue Landy Avenue at Ridge Boulevard Landy Avenue at Ridge Boule	Huntley Avenue at Livingston Drive	Southbound on Huntley Avenue
Hyman Street at Tillson Avenue Jackson Court at Wilson Avenue James Avenue at North Street Southbound on James Avenue James Avenue at Quarter Town Line James Avenue at Quarter Town Line James Avenue at Quarter Town Line James Avenue at Woodland Crescent James Avenue at Woodland Crescent Jane Street at Lowrie Crescent Jane Street at Lowrie Crescent Jane Street at Parkdale Drive Jean Ferrie Court John Pound Road at Highway #3 John Street at Broadway John Street at Reynolds Drive John Street at Reynolds Drive John Street at Jones Crescent Jones Crescent at Weston Drive Joseph Street at Maple Lane Joseph Street at Trottier Drive Judy Avenue at Segal Drive Kara Lane Kamps Crescent at Denrich Avenue Keba Crescent at Reba Crescent Keba Crescent at Braun Avenue Keba Crescent at Brok Street King Street at Brok Street King Street at Durham Street Northbound & Southbound on King Street King Street at Elijn Street Northbound & Southbound on King Street Northbound & Southbound on Ling Street Northbound on Lady Avenue Lady Avenue at Baldwin Street Northbound on Lady Avenue Lady Avenue at Baldwin Street Northbound on Lady Avenue Langrell Avenue at Quarter Town Line Westbound on Lark Street Langrell Avenue at Quarter Town Line Westbound on Lincoln Street Northbound on Lincoln Street Lincoln Street at Vienna Road Westbound on Lincoln Stree	Huntley Avenue at North Street East	Northbound on Huntley Avenue
Jackson Court at Wilson Avenue James Avenue at Quarter Town Line James Avenue at Quarter Town Line James Avenue at Quarter Town Line James Avenue at Woodland Crescent Jane Street at Lowrie Crescent Jane Street at Lowrie Crescent Jane Street at Parkdale Drive Jean Ferrie Court John Pound Road at Highway #3 John Street at Broadway John Street at Broadway John Street at Reynolds Drive Jones Crescent at Westbound on John Street Jones Crescent at Westond on John Street Joseph Street at Maple Lane Joseph Street at Trottier Drive Judy Avenue at Segal Drive Kara Lane at Kara Lane Kamps Crescent at Denrich Avenue Keba Crescent at Braun Avenue Keba Crescent at Braun Avenue King Street at Bridge Street King Street at Brock Street King Street at Tourks Ereet King Street at Tourks Ereet King Street at Frouth Street Northbound on King Street King Street at Tourks Ereet Northbound on King Street King Street at Durham Street Northbound on King Street King Street at Durham Street Northbound on King Street King Street at Bridge Boulevard Lame at Ridge Boulevard Lame at Quarter Town Line Lark Street at Keba Crescent Eastbound on Lark Street Lark Street at Concassion Street Northbound on Lark Street Lark Street at Canary Street Lincoln Street at Keba Crescent Eastbound on Lincoln Street Lincoln Street at Keba Crescent Eastbound on Lincoln Street Lincoln Street at Cloncol Street Lincoln Street at Keba Crescent Eastbound on Lincoln Street Lincoln Street at Cloncol Street Lincoln Street at Venna Road Westbound on Lincoln Street Lincoln Street at Venna Road Westbound on Lincoln Street Lincoln Street at Venna Road Westbound on Lincoln Street	Hurley Avenue at Clarence Street	Southbound on Hurley Avenue
James Avenue at North Street James Avenue at Quarter Town Line James Avenue at Woodland Crescent Jane Street at Lowrie Crescent Jane Street at Lowrie Crescent Jane Street at Parkdale Drive Jean Ferrie Court John Pound Road at Highway #3 John Street at Broadway John Street at Reynolds Drive Jones Crescent at Jones Crescent Jones Crescent at Westbound on John Street Jones Crescent at Westbound on John Street Joseph Street at Tillson Avenue Westbound & Eastbound on John Street Joseph Street at Tillson Avenue Westbound on Joseph Street Judy Avenue at Segal Drive Kara Lane at Kara Lane Keba Crescent at Benrich Avenue Keba Crescent at Braun Avenue King Street at Brok Street King Street at Durham Street Northbound & Southbound on King Street King Street at Eligin Street Northbound & Southbound on King Street Northbound on Land Avenue Langell Avenue at Quarter Town Line N	Hyman Street at Tillson Avenue	Westbound on Hyman Street
James Avenue at Quarter Town Line James Avenue at Woodland Crescent James Avenue at Woodland Crescent Jane Street at Lowrie Crescent Jane Street at Lowrie Crescent Jane Street at Parkdale Drive Jean Ferrie Court John Pound Road at Highway #3 John Street at Broadway John Street at Reynolds Drive Jones Crescent at Jones Crescent Joseph Street at Maple Lane Joseph Street at Tillson Avenue Judy Avenue at Segal Drive Kara Lane at Kara Lane Kamps Crescent at Weba Crescent Keba Crescent at Keba Crescent Keba Crescent at Braun Avenue King Street at Bridge Street King Street at Concession Street King Street at Concession Street King Street at Elgin Street Kong Street at Fligh Street Kong Street at Bridge Street Kong Street at Blowham Street King Street at Blowham Street King Street at Elgin Street King Street at Blowham Street Northbound & Southbound on King Street King Street at Blowham Street Northbound & Southbound on King Street Northbound a Southbound on King Street Northbound on Lady Avenue Lady Avenue at Ridge Boulevard Southbound on Lady Avenue Lamers Court at Devonshire Avenue Lamers Court at Conary Street Northbound on Lark Street Lincoln Street at Cincoln Street Lincoln Street at Vienna Road Westbound on Lincoln Street Lincoln Street at Vienna Road Westbound on Lincoln Street	Jackson Court at Wilson Avenue	
James Avenue at Woodland Crescent Jane Street at Lowrie Crescent Jane Street at Parkdale Drive Jane Freire Court John Pound Road at Highway #3 John Street at Broadway John Street John Street at Westbound on John Street John Street at Maple Lane Joseph Street at Maple Lane Joseph Street at Tillson Avenue Judy Avenue at Trottier Drive Judy Avenue at Trottier Drive Judy Avenue at Segal Drive Southbound on Joseph Street John Street at Segal Drive Southbound on Judy Avenue Judy Avenue at Segal Drive Southbound on Judy Avenue Kara Lane at Kara Lane Kamps Crescent at Denrich Avenue Westbound and Southbound on Kamps Crescent Keba Crescent at Keba Crescent Keba Crescent at Reaun Avenue Eastbound on Keba Crescent Keba Crescent at Bridge Street Northbound & Southbound on King Street King Street at Bridge Street Northbound & Southbound on King Street King Street at Concession Street Northbound & Southbound on King Street North & Southbound on King Street North & Southbound on Land Avenue Landy Avenue at Baldwin Street Northbound & Southbound on King Street Northbound & Southbound on King Street North & Southbound on Land Avenue Landers Court Langrell Avenue Lark Street at Canary Street Northbound on Lark Street Lincoln Street at Vienna Road Westbound on Lincoln Street Linc	James Avenue at North Street	Southbound on James Avenue
Jane Street at Lowrie Crescent Jane Street at Parkdale Drive Jean Ferrie Court John Pound Road at Highway #3 John Street at Broadway John Street at Reynolds Drive Jones Crescent at Jones Crescent Jones Crescent at Westbound on John Street Jones Crescent at Weston Drive Jones Crescent at Weston Drive Joseph Street at Tillson Avenue Judy Avenue at Trottier Drive Judy Avenue at Kea Lane Kamps Crescent at Denrich Avenue Keba Crescent at Broak Street King Street at Brock Street King Street at Brock Street King Street at Elgin Street King Street at Elgin Street Lark Street at Elgan Street Lark Street at Canary Street Lark Street at Town Line Lark Street at Town Kine Lark Street at Concession Lark Street Lark Street at Elgin Street Lark Street at Canary Street Lark Street at Canary Street Lincoln Street at Town Road Westbound on Judy Avenue Westbound on Kara Lane Southbound on Kara Lane Westbound on Keba Crescent Westbound on King Street Northbound & Southbound on King Street Northbound & Southbound on King Street Northbound & Southbound on King Street North & Southbound on King Street North & Southbound on King Street North & Southbound on Lady Avenue Lady Avenue at Ridge Boulevard Southbound on Lady Avenue Lady Avenue at Ridge Boulevard Lamers Court at Devonshire Avenue Lamers Court at Canary Street Northbound on Lark Street Lark Street at Canary Street Northbound on Lark Street Lincoln Street at Vienna Road Westbound on Lincoln Street Lincoln Street at Vienna Road Westbound on Lincoln Street	James Avenue at Quarter Town Line	Eastbound & Westbound on James Street
Jane Street at Parkdale Drive Jean Ferrie Court John Pound Road at Highway #3 John Street at Broadway John Street at Broadway John Street at Reynolds Drive John Street at Reynolds Drive John Street at Hoest Mestbound on John Street Jones Crescent at Jones Crescent Jones Crescent at Weston Drive Joseph Street at Maple Lane Joseph Street at Tillson Avenue Judy Avenue at Trottier Drive Judy Avenue at Segal Drive Kara Lane at Kara Lane Kamps Crescent at Broadway Kestbound on Joseph Street Westbound on Joseph Street Westbound on Joseph Street Westbound on Joseph Street Westbound on Judy Avenue Judy Avenue at Trottier Drive Judy Avenue at Segal Drive Southbound on Judy Avenue Westbound on Judy Avenue Westbound on Kara Lane Kamps Crescent at Denrich Avenue Westbound and Southbound on Kamps Crescent Keba Crescent at Reba Crescent Southbound on Keba Crescent Eastbound on Braun Avenue King Street at Bridge Street Northbound & Southbound on King Street King Street at Concession Street Northbound & Southbound on King Street King Street at Durham Street Northbound & Southbound on King Street King Street at Elgin Street Northbound & Southbound on King Street Northbound & Southbound on Lang Street Northbound on Lady Avenue Lady Avenue at Baldwin Street Northbound on Lady Avenue Lamers Court at Devonshire Avenue Southbound on Langrell Avenue Lark Street at Canary Street Northbound on Lark Street Lark Street at Canary Street Northbound on Langrell Avenue Lark Street at Goshen Road Lincoln Street at Vienna Road Westbound on Lincoln Street	James Avenue at Woodland Crescent	Westbound on James Avenue
Jean Ferrie Court John Pound Road at Highway #3 John Street at Broadway John Street at Broadway John Street at Broadway John Street at Reynolds Drive Jones Crescent at Jones Crescent Jones Crescent at Weston Drive Joseph Street at Maple Lane Joseph Street at Tillson Avenue Judy Avenue at Trottier Drive Judy Avenue at Segal Drive Kara Lane at Kara Lane Kamps Crescent at Braun Avenue Keba Crescent at Braun Avenue King Street at Bridge Street King Street at Brock Street King Street at Elgin Street King Street at Elgin Street King Street at Fourth Street Korth Southbound on King Street King Street at Bround Street King Street at Bloyles Southbound on King Street King Street at Bloyles Southbound on King Street King Street at Bround Street King Street at Bloyles Southbound Southbound on King Street King Street at Bround Street King Street at Bround Street King Street at Bloyles Boulevard King Street at Fourth Street King Street at Bloyles Boulevard Southbound on Lady Avenue Lady Avenue at Ridge Boulevard Lamers Court at Devonshire Avenue Lark Street at Goshen Road Lincoln Street at Vienna Road Westbound on Lincoln Street West & Eastbound on Lincoln Street Lincoln Street at Vienna Road Westbound on Lincoln Street West & Eastbound on Lincoln Street	Jane Street at Lowrie Crescent	Westbound on Jane Street
John Pound Road at Highway #3 John Street at Broadway John Street at Reynolds Drive Jones Crescent at Jones Crescent Jones Crescent at Weston Drive Joseph Street at Maple Lane Judy Avenue at Trottier Drive Keba Crescent at Denrich Avenue King Street at Braun Avenue King Street at Braun Avenue King Street at Tourham Street King Street at Tourham Street King Street at Telison Street King Street at Tourham Street King Street at Durham Street King Street at Eigin Street King Street at Eigin Street King Street at Eigin Street Kouth Southbound on King Street King Street at Eigin St	Jane Street at Parkdale Drive	Eastbound on Jane Street
John Street at Broadway John Street at Reynolds Drive Jones Crescent at Jones Crescent Jones Crescent at Weston Drive Joseph Street at Maple Lane Joseph Street at Tillson Avenue Judy Avenue at Trottier Drive Jouthbound on Judy Avenue Kara Lane at Kara Lane Kamps Crescent at Braun Avenue Keba Crescent at Brock Street King Street at Brock Street King Street at Elgin Street King Street at Elgin Street King Street at Elgin Street Lady Avenue at Boulevard Lark Street at Keba Crescent Keba Count Avenue King Street at Boulevard King Street at Boulevard Lark Street at Concession Lavenue Lark Street at Concescent Lavenue Lark Street at Concescent Lark Street at Brownshire Avenue Lark Street at Concescent Lark Street at Concescent Lark Street at Concescent Lark Street at Boulevard Lamers Court at Devonshire Avenue Lark Street at Goshen Road Lincoln Street at Tillson Street Lincoln Street at Vienna Road	Jean Ferrie Court	Westbound on Jean Ferrie Court
John Street at Broadway John Street at Reynolds Drive Jones Crescent at Jones Crescent Jones Crescent at Weston Drive Joseph Street at Maple Lane Joseph Street at Tillson Avenue Judy Avenue at Trottier Drive Jouthbound on Judy Avenue Kara Lane at Kara Lane Kamps Crescent at Braun Avenue Keba Crescent at Brock Street King Street at Brock Street King Street at Elgin Street King Street at Elgin Street King Street at Elgin Street Lady Avenue at Boulevard Lark Street at Keba Crescent Keba Count Avenue King Street at Boulevard King Street at Boulevard Lark Street at Concession Lavenue Lark Street at Concescent Lavenue Lark Street at Concescent Lark Street at Brownshire Avenue Lark Street at Concescent Lark Street at Concescent Lark Street at Concescent Lark Street at Boulevard Lamers Court at Devonshire Avenue Lark Street at Goshen Road Lincoln Street at Tillson Street Lincoln Street at Vienna Road	John Pound Road at Highway #3	Southbound on John Pound Road
John Street at Reynolds Drive Jones Crescent at Jones Crescent Jones Crescent at Weston Drive Joseph Street at Maple Lane Joseph Street at Tillson Avenue Judy Avenue at Trottier Drive Judy Avenue at Segal Drive Kara Lane at Kara Lane Keba Crescent at Braun Avenue Keba Crescent at Braun Avenue King Street at Bridge Street King Street at Durham Street King Street at Elgin Street Koy Avenue at Ridge Boulevard Langell Avenue at Road Lane Southbound on Lang Street Lark Street at Canary Street Lincoln Street at Tillson Street Lincoln Street at Tillson Street Westbound and Southbound on Kamps Crescent Eastbound on Keba Crescent Eastbound on Braun Avenue Eastbound on Braun Avenue King Street at Bridge Street Northbound & Southbound on King Street North & Southbound on King Street North & Southbound on King Street North & Southbound on Lady Avenue Lady Avenue at Ridge Boulevard Lark Street at Canary Street Lincoln Street at Tillson Street West & Eastbound on Lincoln Street Lincoln Street at Tillson Street West & Eastbound on Lincoln Street Lincoln Street at Vienna Road Westbound on Lincoln Street		Westbound on John Street
Jones Crescent at Jones Crescent Jones Crescent at Weston Drive Joseph Street at Maple Lane Joseph Street at Tillson Avenue Judy Avenue at Trottier Drive Judy Avenue at Segal Drive Kara Lane at Kara Lane Kamps Crescent at Braun Avenue King Street at Bridge Street King Street at Brock Street King Street at Brock Street King Street at Brourham Street King Street at Brourham Street King Street at Bladwin Street King Street at Elgin Street Korth Southbound on King Street King Street at Elgin Street Korth Southbound on King Street King Street at Brourham Street King Street at Bourham Street King Street at Elgin Street King Street at Fourth Street Southbound on Lady Avenue Lady Avenue at Baldwin Street Lady Avenue at Ridge Boulevard Lamers Court at Devonshire Avenue Lark Street at Consecent Lark Street at Goshen Road Lincoln Street at Vienna Road Westbound on Lincoln Street Westbound on Lincoln Street Lincoln Street at Tillson Street Westbound on Lincoln Street Lincoln Street at Vienna Road		Eastbound on John Street
Joseph Street at Maple Lane Joseph Street at Tillson Avenue Judy Avenue at Trottier Drive Judy Avenue at Segal Drive Kara Lane at Kara Lane Kamps Crescent at Denrich Avenue Keba Crescent at Reba Crescent Keba Crescent at Bridge Street King Street at Brock Street King Street at Durham Street King Street at Elgin Street King Street at Fourth Street King Street at Fourth Street King Street at Routh Street King Street at Brouth Street King Street at Elgin Street King Street at Fourth Street King Street at Fourth Street King Street at Ridge Boulevard Lamers Court at Devonshire Avenue Lark Street at Canary Street Lark Street at Goshen Road Lincoln Street at Tillson Street Westbound on Lincoln Street Westbound on Lincoln Street Westbound on Lincoln Street West & Eastbound on Lincoln Street		Westbound on Jones Crescent
Joseph Street at Tillson Avenue Judy Avenue at Trottier Drive Judy Avenue at Segal Drive Kara Lane at Kara Lane Kamps Crescent at Denrich Avenue Keba Crescent at Braun Avenue King Street at Bridge Street King Street at Concession Street King Street at Elgin Street King Street at Fourth Street King Street at Fourth Street King Street at Baldwin Street King Street at Boulevard King Street at Concession Street King Street at Elgin Street King Street at Fourth Street King Street at Fourth Street King Street at Fourth Street King Street at Elgin Street King Street at Elgin Street King Street at Fourth Street King Street at Goshen Road King Street at Fourth Street King Street at Vienna Road Kestbound on Lincoln Street King Street at Vienna Road Kestbound on Lincoln Street King Street at Vienna Road	Jones Crescent at Weston Drive	Southbound on Jones Crescent
Joseph Street at Tillson Avenue Judy Avenue at Trottier Drive Judy Avenue at Segal Drive Kara Lane at Kara Lane Kamps Crescent at Denrich Avenue Keba Crescent at Braun Avenue King Street at Bridge Street King Street at Concession Street King Street at Elgin Street King Street at Fourth Street King Street at Fourth Street King Street at Baldwin Street King Street at Boulevard King Street at Concession Street King Street at Elgin Street King Street at Fourth Street King Street at Fourth Street King Street at Fourth Street King Street at Elgin Street King Street at Elgin Street King Street at Fourth Street King Street at Goshen Road King Street at Fourth Street King Street at Vienna Road Kestbound on Lincoln Street King Street at Vienna Road Kestbound on Lincoln Street King Street at Vienna Road	Joseph Street at Maple Lane	Westbound & Eastbound on Joseph St.
Judy Avenue at Trottier Drive Judy Avenue at Segal Drive Kara Lane at Kara Lane Kamps Crescent at Denrich Avenue Keba Crescent at Keba Crescent Keba Crescent at Braun Avenue King Street at Bridge Street King Street at Concession Street King Street at Elgin Street King Street at Fourth Street King Street at Bladwin Street Northbound & Southbound on King Street King Street at Bridge Street Northbound & Southbound on King Street King Street at Concession Street King Street at Durham Street Northbound & Southbound on King Street King Street at Elgin Street North & Southbound on King Street North & Southbound on Lady Avenue Lady Avenue at Baldwin Street Northbound on Lady Avenue Lamers Court at Devonshire Avenue Lamers Court at Devonshire Avenue Lark Street at Canary Street Northbound on Lamers Court Langrell Avenue at Quarter Town Line Westbound on Lark Street Lark Street at Keba Crescent Eastbound on Lark Street Lincoln Street at Tillson Street West & Eastbound on Lincoln Street Lincoln Street at Vienna Road Westbound on Lincoln Street		
Judy Avenue at Segal Drive Kara Lane at Kara Lane Kamps Crescent at Denrich Avenue Keba Crescent at Keba Crescent Keba Crescent at Braun Avenue King Street at Bridge Street King Street at Concession Street King Street at Durham Street King Street at Elgin Street Northbound & Southbound on King Street King Street at Bridge Street Northbound & Southbound on King Street King Street at Concession Street Northbound & Southbound on King Street King Street at Durham Street Northbound & Southbound on King Street King Street at Elgin Street North & Southbound on King Street North & Southbound on Lady Avenue Lady Avenue at Baldwin Street Lady Avenue at Ridge Boulevard Lamers Court at Devonshire Avenue Lamers Court at Devonshire Avenue Lark Street at Canary Street Northbound on Langrell Avenue Lark Street at Keba Crescent Eastbound on Lark Street Lincoln Street at Tillson Street West & Eastbound on Lincoln Street Lincoln Street at Vienna Road Westbound on Lincoln Street		
Kara Lane at Kara Lane Kamps Crescent at Denrich Avenue Keba Crescent at Keba Crescent Keba Crescent at Braun Avenue King Street at Bridge Street King Street at Brock Street King Street at Durham Street King Street at Elgin Street King Street at Fourth Street King Street at Fillson Street King Street King Street at Fillson Street King Street King Street King Street King Street Korthbound on Lady Avenue Southbound on Lady Avenue Southbound on Lamers Court Westbound on Lark Street Lincoln Street at Goshen Road Kestbound on Lincoln Street King Street Korthbound on King Street Northbound on King Street Northbound on Lady Avenue Southbound on Lady A		
Keba Crescent at Keba Crescent Keba Crescent at Braun Avenue King Street at Bridge Street King Street at Brock Street King Street at Concession Street King Street at Durham Street Northbound & Southbound on King Street King Street at Elgin Street Northbound & Southbound on King Street King Street at Elgin Street North & Southbound on King Street North & Southbound on Lady Avenue Lady Avenue at Baldwin Street Northbound on Lady Avenue Lady Avenue at Ridge Boulevard Southbound on Lady Avenue Lamers Court at Devonshire Avenue Southbound on Lamers Court Langrell Avenue at Quarter Town Line Westbound on Langrell Avenue Lark Street at Canary Street Northbound on Lark Street Lark Street at Keba Crescent Eastbound on Lark Street Lincoln Street at Tillson Street West & Eastbound on Lincoln Street Lincoln Street at Vienna Road Westbound on Lincoln Street		
Keba Crescent at Keba Crescent Keba Crescent at Braun Avenue King Street at Bridge Street King Street at Brock Street King Street at Concession Street King Street at Durham Street Northbound & Southbound on King Street King Street at Durham Street Northbound & Southbound on King Street King Street at Durham Street Northbound & Southbound on King Street King Street at Elgin Street North & Southbound on King Street North & Southbound on Lady Avenue Lady Avenue at Baldwin Street Northbound on Lady Avenue Lady Avenue at Ridge Boulevard Southbound on Lady Avenue Lamers Court at Devonshire Avenue Southbound on Lamers Court Northbound on Lamers Court Westbound on Langrell Avenue Lark Street at Canary Street Northbound on Lark Street Lark Street at Keba Crescent Eastbound on Lark Street Lincoln Street at Tillson Street West & Eastbound on Lincoln Street Lincoln Street at Vienna Road Westbound on Lincoln Street	Kamps Crescent at Denrich Avenue	·
Keba Crescent at Braun Avenue King Street at Bridge Street King Street at Brock Street King Street at Concession Street King Street at Durham Street King Street at Elgin Street King Street at Fourth Street Northbound & Southbound on King Street King Street at Fourth Street North & Southbound on King Street North & Southbound on Lady Avenue Lady Avenue at Baldwin Street Northbound on Lady Avenue Lamers Court at Devonshire Avenue Lamers Court at Devonshire Avenue Langrell Avenue at Quarter Town Line Northbound on Langrell Avenue Lark Street at Canary Street Northbound on Lark Street Lark Street at Keba Crescent Eastbound on Lark Street Lincoln Street at Tillson Street West & Eastbound on Lincoln Street Lincoln Street at Vienna Road Westbound on Lincoln Street	Keba Crescent at Keba Crescent	
King Street at Bridge Street King Street at Brock Street King Street at Concession Street King Street at Durham Street King Street at Elgin Street King Street at Fourth Street Lady Avenue at Baldwin Street Lamers Court at Devonshire Avenue Lark Street at Canary Street Lark Street at Keba Crescent Lincoln Street at Tollson Street Northbound & Southbound on King Street North & Southbound on King Street Northbound on Lady Avenue Southbound on Lady Avenue Southbound on Lady Avenue Southbound on Lamers Court Westbound on Lamers Court Langrell Avenue at Quarter Town Line Lark Street at Canary Street Lincoln Street at Goshen Road Lincoln Street at Vienna Road Northbound on Lincoln Street Westbound on Lincoln Street Westbound on Lincoln Street		
King Street at Concession Street King Street at Concession Street King Street at Durham Street King Street at Elgin Street King Street at Fourth Street North & Southbound on King Street Northbound on Lady Avenue Southbound on Lady Avenue Southbound on Lamers Court Lamers Court at Devonshire Avenue Langrell Avenue at Quarter Town Line Westbound on Langrell Avenue Lark Street at Canary Street Northbound on Lark Street Eastbound on Lark Street Eastbound on Lincoln Street Lincoln Street at Tillson Street West & Eastbound on Lincoln Street Lincoln Street at Vienna Road Westbound on Lincoln Street		
King Street at Concession Street King Street at Durham Street Northbound & Southbound on King Street North & Southbound on Lady Avenue Lady Avenue at Baldwin Street Northbound on Lady Avenue Southbound on Lamers Court Northbound on Lamers Court Northbound on Lamers Court Northbound on Langrell Avenue Northbound on Lark Street Lark Street at Canary Street Northbound on Lark Street Eastbound on Lark Street Lincoln Street at Goshen Road Eastbound on Lincoln Street Nest & Eastbound on Lincoln Street		
King Street at Durham Street King Street at Elgin Street King Street at Fourth Street Lady Avenue at Baldwin Street Lady Avenue at Ridge Boulevard Lamers Court at Devonshire Avenue Langrell Avenue at Quarter Town Line Lark Street at Canary Street Lark Street at Keba Crescent Lincoln Street at Tillson Street Northbound & Southbound on King Street Northbound on Lady Avenue Southbound on Lady Avenue Southbound on Lamers Court Westbound on Langrell Avenue Lark Street at Canary Street Eastbound on Lark Street Eastbound on Lark Street West & Eastbound on Lincoln Street Lincoln Street at Vienna Road Westbound on Lincoln Street		Northbound & Southbound on King Street
King Street at Elgin Street King Street at Fourth Street Lady Avenue at Baldwin Street Lady Avenue at Ridge Boulevard Lamers Court at Devonshire Avenue Langrell Avenue at Quarter Town Line Lark Street at Canary Street Lark Street at Keba Crescent Lincoln Street at Tillson Street Lincoln Street at Vienna Road North & Southbound on King Street Northbound on Lady Avenue Southbound on Lady Avenue Southbound on Lamers Court Westbound on Langrell Avenue Northbound on Lark Street Eastbound on Lark Street Eastbound on Lincoln Street West & Eastbound on Lincoln Street West & Eastbound on Lincoln Street		
King Street at Fourth Street Lady Avenue at Baldwin Street Northbound on Lady Avenue Lady Avenue at Ridge Boulevard Southbound on Lady Avenue Lamers Court at Devonshire Avenue Southbound on Lamers Court Westbound on Langrell Avenue Lark Street at Canary Street Northbound on Lark Street Lark Street at Keba Crescent Lincoln Street at Goshen Road Lincoln Street at Tillson Street West & Eastbound on Lincoln Street Lincoln Street at Vienna Road Westbound on Lincoln Street	Ŭ	
Lady Avenue at Baldwin Street Lady Avenue at Ridge Boulevard Lamers Court at Devonshire Avenue Langrell Avenue at Quarter Town Line Lark Street at Canary Street Lark Street at Keba Crescent Lincoln Street at Goshen Road Lincoln Street at Tillson Street Lincoln Street at Vienna Road Northbound on Lark Street Eastbound on Lark Street Eastbound on Lincoln Street West & Eastbound on Lincoln Street West & Eastbound on Lincoln Street West & Eastbound on Lincoln Street		
Lady Avenue at Ridge Boulevard Lamers Court at Devonshire Avenue Langrell Avenue at Quarter Town Line Lark Street at Canary Street Lark Street at Keba Crescent Lincoln Street at Goshen Road Lincoln Street at Tillson Street Lincoln Street at Vienna Road Southbound on Lady Avenue Westbound on Lamers Court Westbound on Langrell Avenue Northbound on Lark Street Eastbound on Lark Street Eastbound on Lincoln Street West & Eastbound on Lincoln Street West & Eastbound on Lincoln Street		
Lamers Court at Devonshire Avenue Langrell Avenue at Quarter Town Line Lark Street at Canary Street Lark Street at Keba Crescent Lincoln Street at Goshen Road Lincoln Street at Tillson Street Lincoln Street at Vienna Road Westbound on Lark Street Eastbound on Lincoln Street West & Eastbound on Lincoln Street West & Eastbound on Lincoln Street		·
Langrell Avenue at Quarter Town Line Lark Street at Canary Street Lark Street at Keba Crescent Lincoln Street at Goshen Road Lincoln Street at Tillson Street Lincoln Street at Vienna Road Westbound on Lark Street Eastbound on Lincoln Street West & Eastbound on Lincoln Street West & Eastbound on Lincoln Street		
Lark Street at Canary Street Lark Street at Keba Crescent Lincoln Street at Goshen Road Lincoln Street at Tillson Street Lincoln Street at Vienna Road West & Eastbound on Lincoln Street West & Eastbound on Lincoln Street West & Eastbound on Lincoln Street		
Lark Street at Keba Crescent Lincoln Street at Goshen Road Lincoln Street at Tillson Street Lincoln Street at Vienna Road Eastbound on Lincoln Street West & Eastbound on Lincoln Street West on Lincoln Street	<u> </u>	
Lincoln Street at Goshen Road Eastbound on Lincoln Street Lincoln Street at Tillson Street West & Eastbound on Lincoln Street Lincoln Street at Vienna Road Westbound on Lincoln Street		
Lincoln Street at Tillson Street West & Eastbound on Lincoln Street Lincoln Street at Vienna Road Westbound on Lincoln Street		
Lincoln Street at Vienna Road Westbound on Lincoln Street		
ELIMONY ON ON ALIVINATIONA DILVO LEGGEOUGIU DI ELIMONY DILVO	Lindsay Street at Magnolia Drive	Eastbound on Lindsay Street

INTERSECTION	FACING TRAFFIC
Lindsay Street at Tillson Avenue	Westbound on Lindsay Street
Lisgar Avenue at Broadway	Westbound on Lisgar Avenue
Lisgar Avenue at Bridge Street	Northbound & Southbound on Lisgar Avenue
Lisgar Avenue at Brock Street	Southbound on Lisgar Avenue
Lisgar Avenue at Concession Street	Northbound & Southbound on Lisgar Avenue
Lisgar Court at Concession Street	2-Southbound on Lisgar Court
Livingston Drive at Coulthard Street	Westbound on Livingston Drive
Livingston Drive at Huntley Avenue	Eastbound on Livingston Drive
London Street at Bidwell Street	Eastbound & Westbound on London Street
London Street at Broadway	Eastbound & Westbound on London Street
London Street at Oxford Street	Eastbound on London Street
Lorriane Avenue at Potters Road	Eastbound on Lorriane Avenue
Lot 7A at Harvey Street	2-Westbound on Lot 7A
Lowrie Crescent at Dereham Drive	Southbound on Lowrie Crescent
Lowrie Crescent at Wilson Avenue	Northbound on Lowrie Crescent
Lyndale Road at Glendale Drive	Southbound on Lyndale Road
Magnolia Drive at Barker Street	Northbound on Magnolia Drive
Magnolia Drive at Peach Street	Eastbound & Westbound on Magnolia Drive
Mallard Street at Braun Avenue	Eastbound on Mallard Street
Maple Court at Concession Street	Northbound on Maple Court
Maple Court at Maple Lane	Southbound on Maple Court
Maple Lane at Brock Street East	Northbound & Southbound on Maple Lane
Maple Lane at Concession Street	North & Southbound on Maple Lane
Maple Lane at Joseph Street	Northbound on Maple Lane
Maple Villa Court at Concession St East	Southbound on Maple Villa Court
Martin Street at Canary Street	Northbound & Southbound on Martin Street
Martin Street at Lark Street	Southbound on Martin Street
Mary Street at Joseph Street	Southbound on Mary Street
Mary Street at Kara Lane	Northbound on Mary Street
McDonald Court at Wilson Avenue	Westbound on McDonald
McGuire Crescent (West Lag) at	Northbound on McGuire Crescent
Glendale Drive	
McGuire Crescent (East Lag) at Glendale	Northbound on McGuire Crescent
Drive	
McKenzie Street at Harvey Street	Westbound on McKenzie Street
Monice Street at Barker Street	Westbound on Monice Street
Moose Street at Broadway Street	Eastbound on Moose Street
Morning Glory Drive at Crocus Avenue	Northbound on Morning Glory Drive
Morning Glory Drive at Trillium Drive	Southbound on Morning Glory Drive
Myrtle Street at William Street	Northbound on Myrtle Street
Nancy Court at Glendale Drive	Southbound on Nancy Court

INTERSECTION	FACING TRAFFIC
Neff Alley at Ball Street	Eastbound and Westbound on Ball St.
Neff Alley at Goshen Street	Eastbound on Goshen Street
Neff Alley at Ontario Street	Eastbound and Westbound on Neff Alley
Neff Alley at Tillson Street	Westbound on Neff Alley
Nelson Street at Tillson Avenue	Westbound on Nelson Street
Nelson Street atWellington Street	Eastbound on Nelson Street
Niagara Street at Broadway	Eastbound on Niagara Street
Niagara Street at Victoria Street	Westbound on Niagara Street
Northern Lane at North Street East	Southbound on Northern Lane
North Street at Tillson Avenue	Eastbound & Westbound on North Street
North Street West at Quarter Town Line	Eastbound & Westbound on North Street West
Northview Drive at Quarter Town Line	Westbound on Northview Drive
Oak Street at Earle Street	Southbound on Oak Street
Oak Street at Tillson Street	Eastbound on Oak Street
Old Vienna Road at Simcoe Street	Northbound on Old Vienna Road
Old Vienna Road at Vienna Road	Southbound on Old Vienna Road
Ontario Street at Duncan Street	Northbound & Southbound on Ontario Street
Ontario Street at Lincoln Street	Northbound & Southbound on Ontario Street
Ontario Street at Simcoe Street	Northbound on Ontario Street
Otter Court at Demeyere Avenue	Westbound on Otter Court
Owl Drive at Tanager Drive	Eastbound on Owl Drive
Owl Drive at Woodcock Drive	Westbound on Owl Drive
Palmer Alley at Sanders Street	Southbound on Palmer Alley
Palmer Alley at Hardy Avenue	Southbound on Palmer Alley
Park Avenue at Concession Street	Southbound on Park Avenue
Park Avenue at Gowrie Street	Northbound on Park Avenue
Parkdale Avenue at Charlotte Avenue	2-Eastbound on Parkdale
Park Drive at North Street West	Northbound on Park Drive
Park Drive at Park Place	Southbound on Park Drive
Park Place at Quarter Town Line	Westbound on Park Place
Parkdale Avenue at Charlotte Avenue	2-Eastbound on Parkdale Avenue
Parkside Drive at Glendale Drive	Northbound on Parkside Drive
Parkwood Drive at Concession Street	Northbound & Southbound on Parkwood Drive
Parkwood Drive at Demeyere Avenue	North & Southbound on Parkwood Drive
Parkwood Court at Parkwood Drive	Westbound on Parkwood Court
Peach Street at Barker Street	Northbound & Southbound on Peach Street
Peach Street at Kara Lane	Southbound on Peach Street
Peach Street at Magnolia Drive	Northbound & Southbound on Peach Street
Pearl Street at Maple Lane	Eastbound & Westbound on Pearl Street

INTERSECTION	FACING TRAFFIC
Pearl Street at Tillson Avenue	Westbound on Pearl Street
Pheasant Court at Woodcock Drive	Southbound on Pheasant Court
Pine Avenue at Earle Street	Northbound & Southbound on Pine Avenue
Pine Avenue at Simcoe Street	Northbound on Pine Avenue
Pine Street at Maple Lane	Eastbound & Westbound on Pine Street
Pine Street at Pearl Street	Northbound on Pine Street
Pine Street at Tillson Avenue	Westbound on Pine Street
Poplar Street at Allen Street	Northbound on Poplar Street
Poplar Street at Glendale Drive	Southbound on Poplar Street
Primrose Drive at Crocus Avenue	Northbound on Primrose Drive
Primrose Drive at Trillium Drive	Southbound on Primrose Drive
Prospect Street at Broadway	Eastbound on Prospect Street
Prospect Street at Bidwell Street	Westbound on Prospect Street
PUC Alley at Elgin Street	Southbound on PUC Alley
PUC Alley at Durham Street	Northbound on PUC Alley
Quarter Town Line at Baldwin Street	Northbound and Southbound on Quarter Town Line
Quarter Town Line at Concession Street	North & Southbound on Quarter Town Line
Quarter Town Line Road at North Street	Northbound & Southbound on Quarter Town Line
Queen Street at Bridge Street	Northbound & Southbound on Queen St.
Queen Street at Concession Street	Northbound & Southbound on Queen St.
Queen Street at Durham Street	North & Southbound on Queen St.
Queen Street at Elgin Street	Northbound & Southbound on Queen St.
Queen Street at Fourth Street	Northbound & Southbound on Queen St.
Queen Street at Lisgar Avenue	Southbound on Queen Street
Railway Alley at Denton Avenue	Westbound on Railway Alley
Railway Alley at Gowrie Street	Southbound on Railway Alley
Reid Street at Concession Street West	Northbound on Reid Street
Reid Street at Wilson Avenue	Southbound on Reid Street
Ridge Boulevard at Woodhaven Drive	Westbound on Ridge Boulevard
Ridgeview Avenue at Vienna Road (Hwy #19)	Eastbound on Ridgeview Avenue
Ridout Street at Bidwell Street	Eastbound &Westbound on Ridout Street
Ridout Street at Harvey Street	Eastbound on Ridout Street
Ridout Street at Rolph Street	Westbound on Ridout Street
Richard Court at Lady Avenue	Westbound on Richard Court
Robin Road at Bobolink Drive	Northbound on Robin Road
Robin Road at Owl Drive	Southbound on Robin Road
Rodgers Street at Tillson Avenue	Westbound on Rodgers Street
Rokeby Side Road at Bell Mill Side Road	Eastbound on Rokeby Side Road

INTERSECTION	FACING TRAFFIC
Rolph Street at Baldwin	Southbound on Rolph Street
Rolph Street at Bear Street	North & Southbound on Rolph Street
Rolph Street at Concession Street	Northbound on Rolph Street
Rosalynn Circle at Allen Street	Eastbound on Rosalynn Circle
Ross Street at Gowrie Street	Southbound on Ross Street
Rouse Street at Young Street	Westbound on Rouse Street
Rouse Street at Vienna Road	Eastbound & Westbound on Rouse Street
Sanders Street at Broadway	Westbound on Sanders Street
Sanders Street at Reynolds Drive	Eastbound on Sanders Streets
Sanders Crescent at Dereham Drive	Northbound on Sanders Crescent
Sanders Crescent at QuarterTown Line	Westbound on Sanders Crescent
Sandy Court at Tillson Avenue	Eastbound on Sandy Court
Seaton Crescent at Beretta Street	Southbound on Seaton Crescent
Seaton Crescent at Harvest Avenue	Westbound on Seaton Crescent
Second Street at Delevan Crescent	Westbound on Second Street
Second Street at Lisgar Avenue	Eastbound on Second Street
Segal Drive at Trottier Drive	Westbound on Segal Drive
Seres Drive at Wilson Avenue	2-Eastbound on Seres Drive
Sierra Street at Trailview Drive	Westbound on Sierra Street
Sierra Street at Victoria Way	Eastbound on Sierra Street
Sinclair Drive at Wilson Avenue	2-Eastbound on Sinclair Drive
Southridge Road at Quarter Town Line	Eastbound on Southridge Road
Southridge Road at Dogwood Drive	Westbound on Southridge Road
Spruce Street at Vienna Road	Westbound on Spruce Street
Spruce Street at Bell Mill Side Road	Eastbound on Spruce Street
Stoney Court at Van Norman Drive	Eastbound on Stoney Court
Stubbs Court at Cedar Street	Eastbound on Stubbs Court
Sycamore Drive at Beech Street	Westbound on Sycamore Drive
Sycamore Drive at William Street	Eastbound on Sycamore Drive
Tanager Drive at Falcon Road	Eastbound on Tanager Drive
Tanager Drive at Falcon Road	Southbound on Tanager Drive
Tanager Drive at Owl Drive	Northbound on Tanager Drive
Third Street at Delevan Crescent	Westbound on Third Street
Third Street at King Street	Westbound on Third Street
Third Street at Lisgar Avenue	Eastbound & Westbound on Third Street
Third Street at Queen Street	Eastbound on Third Street
Third Street at Tillson Avenue	Eastbound on Third Street
Thistle Court at Goldenrod Drive	Westbound on Thistle Court
Thomas Avenue at Demeyere Avenue	2-Southbound on Thomas Avenue
Thorncliffe Circle at Allen Street	Southbound on Thorncliffe Circle
Tillson Avenue at North Street	Northbound on Tillson Avenue
Tillson Street at Town Line Road	Southbound on Tillson Street

INTERSECTION	FACING TRAFFIC
Town Line Road at Goshen Road	Eastbound & Westbound on Town Line Road
Town Line Road at Vienna Road	Westbound on Town Line Road
Trailview Drive at Victoria Way	Eastbound on Trailview Drive
Trillium Drive at Quarter Town Line	Eastbound on Trillium Drive
Trottier Drive at Baldwin Street	Southbound on Trottier Drive
Trottier Drive at Segal Drive	Southbound on Trottier Drive
Tulip Drive at Southridge Road	Northbound on Tulip Drive
Tulip Drive at Trillium Drive	Southbound on Tulip Drive
Valley Road at Glenridge Road	Northbound on Valley Road
Valleyview Lane at Washington Grand Avenue	Northbound & Southbound on Valleyview Lane
Van Street at Old Vienna Road	Eastbound on Van Street
Van Norman Drive at Centennial Avenue	Southbound on Van Norman Drive
Van Norman Drive at Lisgar Avenue	Southbound on Van Norman Drive
Vance Drive at North Street	Northbound on Vance Drive
Venison Street at Rolph Street	Eastbound & Westbound on Venison Street
Venison Street at Bidwell Street	Eastbound & Westbound on Venison Street
Venison Street at Broadway	Eastbound & Westbound on Venison Street
Venison Street at Lisgar Avenue	Eastbound on Venison Street
Verna Drive at Tillson Street	Eastbound on Verna Drive
Victoria Street at Concession Street	Southbound on Victoria Street
Victoria Street at Glendale Drive	Northbound on Victoria Street
Victoria Way at Sanders Crescent	Northbound on Victoria Way
Victoria Way at Trailview Drive	Westbound on Victoria Way
Virginia Street at Adams Avenue	Westbound on Virginia Street
Wabash Road at Bell Mill Side Road	East & Westbound on Wabash Road
Washington Grand Avenue at Bidwell	Eastbound & Westbound on Washington
	Grand Avenue
Washington Grand Avenue at Broadway	Eastbound onWashington Grand Avenue
	Eastbound & Westbound on Washington
	Grand Avenue
Welding Road at Sanders Street	Southbound on Welding Road
Wellington Street at Barker Street	Southbound on Wellington Street
	Northbound on Wellington Street
	Northbound on Wellington Street
Westfield Drive at Quarter Town Lin Road	Eastbound on Driveway
	Northbound on Weston Drive
	Northbound on Weston Drive
·	Northbound on Whispering Pine Lane
	Westbound on Wilkins Crescent
	Northbound on Wilkins Crescent
William Street at Quarter Town Line	Eastbound on Williams Street
William Street at Beech Street	Westbound on William Street

INTERSECTION	FACING TRAFFIC
Wilson Avenue at Baldwin Street	Southbound on Wilson Avenue
Wilson Avenue at Charlotte Avenue	Eastbound & Westbound on Wilson Avenue
Wilson Avenue at Denrich Avenue	Eastbound on Wilson Avenue
Wilson Avenue at Dereham Drive	Northbound & Southbound on Wilson Avenue
Windemere Avenue at Allen Street	Northbound on Windemere Avenue
Windemere Avenue at Winona Drive	Southbound on Windemere Avenue
Winona Drive at Adams Avenue	Eastbound on Winona Drive
Winona Drive at Glendale Drive	Westbound on Winona Drive
Wolf Street at Bidwell Street	Eastbound & Westbound on Wolf Street
Wolf Street at Broadway	Eastbound on Wolf Street
Wolf Street at Rolph Street	Westbound on Wolf Street
Woodcock Drive at Bobolink Drive	Northbound on Woodcock Drive
Woodcock Drive at North Street	Southbound on Woodcock Drive
Woodhaven Drive at Baldwin Street	Northbound on Woodhaven Drive
Woodhaven Drive at Woodhaven Drive	Eastbound on Woodhaven
Woodland Crescent at North Street	Southbound on Woodland Crescent
Woodland Crescent at Quarter Town	Eastbound on Woodland Crescent
Line Road	
Woodside Drive at Hilldrop Crescent	Eastbound on Woodside Drive
Woodside Drive at Woodland Crescent	Westbound on Woodside Crescent
Wren Court at Woodcock Drive	Northbound on Wren Court
Young Street at Vienna Road	Eastbound on Young Street

Schedule 10: Designated Yield Signs

INTERSECTION	FACING TRAFFIC
Merging lane Broadway to North St W	Westbound on North St W
Merging lane Broadway to North St E	Eastbound on North St E
Merging lane Tillson Ave to North St E	Eastbound on North St E
Merging lane North St E to Cranberry Rd	Northbound on Cranberry Rd
Merging lane North St W to Tillson Ave	Southbound on Tillson Ave
Merging lane Cranberry Rd to North St E	Westbound on North St E
Merging lane Simcoe St to Tillson Ave	Northbound on Tillson Ave
Merging lane Simcoe Street to Vienna Road	Southbound on Vienna Road
Merging lane Vienna Rd to Highway 3	Westbound on Highway 3
Merging lane Highway 3 to Highway 19	Northbound on Highway 19
Merging lane Highway 19 to Highway 3	Eastbound on Highway 3

INTERSECTION	FACING TRAFFIC
Merging lane Highway 3 to Vienna Rd	Southbound on Vienna Rd
Merging lane John Pound Rd to Highway 3	Westbound on Highway 3

Schedule 11: One Way Streets

HIGHWAY	FROM	то	DIRECTION
Hale Street	Raccoon Alley	Rolph Street	West/East
Fox Alley	Venison St W	40 meters South of	North
		Venison St W	

Schedule 12: Through Highways

HIGHWAY	FROM	то
Allen Street	Northerly limits of Adams Avenue	Easterly limits of Glendale Drive
Baldwin Street	Easterly limits of Quarter Town Line	Westerly limits of Broadway
Bear Street	Westerly limits of Rolph Street	Westerly limits of Broadway
Bell Mill Road	Southerly limits of Town Line Road	Southerly limits of Wabash Road
Bidwell Street	Southerly limits of Prospect Street	Southerly limits of Baldwin Street
Bidwell Street	Northerly limits of Baldwin Street	Southerly limits ofWashington Grand Avenue
Bidwell Street	Northerly limits of Washington Grand Avenue	Southerly limits of Bear Street
Bidwell Street	Northerly limits of Bear Street	Southerly limits of Concession Street
Bridge Street East	Easterly limits of Broadway	Westerly limits of Lisgar Avenue
Bridge Street East	Easterly limits of Lisgar Avenue	Westerly limits of Tillson Avenue
Broadway	Southerly limits of London Street	Northerly Town limits
Broadway	Easterly limits of Broadway	Westerlylimits of Harvey Street
Brock Street	Easterly limits of Tillson Avenue	Easterly limits of Maple Lane
Brock Street	Easterly limits of Broadway	Westerlylimits of Harvey Street
Brock Street	Easterly limits of Harvey Street	Westerly limits of Tillson Avenue
Cedar Street	Southerly limits of Simcoe Street	Northerly limits of Lincoln Street

HIGHWAY	FROM	то
Charlotte Avenue	Southerly limits of Concession Street	Northerly limits of Dereham Street
Concession Street	West Town limits of Broadway	Westerly limits of Lisgar Avenue
Concession Street	Easterly limits of Lisgar Avenue	Westerly limits of Tillson Avenue
Concession Street	Easterly limits of Tillson Avenue	CPR Railway Crossing
Concession Street	Easterly limits of Tillson Avenue	Westerly limits of Maple Lane
Concession Street	Easterly limits of Maple Lane	East Town Limit
Dereham Drive	Easterly limits of Sanders Crescent	Northerly limits of Baldwin Street
Devonshire Avenue	Easterly limits of Broadway	Northerly limits of Lisgar Avenue
Duncan Street	Easterly limits of Tillson Avenue	Westerly limits of Goshen Street
Durham Street	Easterly limits of Lisgar Avenue	Westerly limits of Tillson Avenue
Elgin Street	Westerly limits of Queen Street	Westerly limits of Tillson Avenue
Falcon Road	Northerly limits of North Street	Northerly limits of Owl Drive
Fourth Street	Easterly limits of Lisgar Avenue	Westerly limits of Tillsonburg
Glendale Drive	Northerly limits of Camdon Court	Westerly limits of Broadway
Goshen Street	Southerly limits of Simcoe Street	Southerly limits of Town Line Road
Gowrie Street	Easterly limits of Broadway	Easterly limits of Park Avenue
Bridge/Venison Street	Easterly limits of Broadway	Westerly limits of Tillson Avenue
Hardy Avenue	Northerly limits of Sanders Street	Easterly limits of Hardy Avenue
Harvey Street	Northerly limits of Brock Street	Northerly limits of Ridout Street
Hillyndale Road	Northerly limits of Potters Road	Northerly limits of Birch Drive
John Street	Easterly limits of Broadway	Entrance to Memorial Park
John Pound Road	Southerly limits of London Street	Northerly limits of Kings Hwy #3
King Street	Southerly limits of Fourth Street	Northerly limits of Concession Street
Lincoln Street	Westerly limits of Goshen Street	Easterly limits of Tillson Street
Lincoln Street	Westerly limits of Tillson Street	Easterly limits of Vienna Road
Lisgar Avenue	Southerly limits of Bridge Street	Northerly limits of Brock Street
Lisgar Avenue	Northerly limits of Hale Street	Southerly limits of Concession Street
Lisgar Avenue	Northerly limits of Concession Street	Easterly limits of Broadway
Lorraine Avenue	Northerly limits of Birch Drive	Northerly limits of Potters Road

HIGHWAY	FROM	то
North Street	Westerly limits of Woodland Crescent	Westerly limits of Broadway
*North Street	Easterly limits of Broadway	Easterly limits of Angus Street
Oxford Street	Easterly limits of Broadway	Easterly limits of Tillson Avenue
Parkwood Drive	Easterly limits of Maple Lane	Southerly limits of Concession Street
Potters Road	Northerly limits of Simcoe Street	Westerly limits of North Town Line Road
Quarter Town Line	Southerly limits of Baldwin Street	Southerly limits of Concession Street
Quarter Town Line	Northerly limits on Concession Street	Southerly limits of North Street
Quarter Town Line	Northerly limits of North Street	Northerly limits of Fairview Street
Queen Street	Northerly limits of Concession Street	Southerly limits of Fourth Street
Rolph Street	Northerly limits of Baldwin Street	Southerly limits of Bear Street
Rolph Street	Northerly limits of Bear Street	Southerly limits of Concession Street
Sanders Street	Easterly limits of Broadway	Entrance to Memorial Park
Simcoe Street *from Vienna Road East	Easterly limits of Tillson Avenue	Westerly limits of Town Line Road
Tanager Drive	Northerly limits of Owl Drive	Northerly limits of Bobolink Drive
*Tillson Avenue	Northerly limits of Oxford Street	Southerly limits of North Street
*Tillson Avenue	Northerly limits of North Street	CPR Railway Crossing
Tillson Street	Southerly limits of Simcoe Street	Northerly limits of Town Line Road
Town Line Road	Easterly limits of Vienna Road	Westerly limits of Goshen Street
Town Line Road	Easterly limits of Goshen Street	Westerly limits of North Town Line
Trottier Drive	Northerly limits of Baldwin Street	Northerly limits of Segal Drive
Van Norman Drive	Northerly limits of Lisgar Avenue	Northerly limits of Centennial Avenue
Victoria Street	Northerly limits of Concession Street	Southerly limits of Glendale Drive
Vienna Road	Southerly limits of Simcoe Street	Northerly limits of Kings Hwy #3
Vienna Road	Southerly limits of Kings Hwy #3	CNR Wabash Railway Crossing

HIGHWAY	FROM	то
	Easterly limits of Charlotte Avenue	Northerly limits of Denrich Avenue
	Southerly limits of Denrich Avenue	Northerly limits of Baldwin Street
Woodcock Drive	Northerly limits of North Street	Southerly limits of Bobolink Drive

Note: *denotes County Roads within jurisdiction of Municipality

Schedule 13: Heavy Traffic Routes

HIGHWAY	FROM	то	PERMITTED TIME
Broadway	Northern Limit	John Pound Road	24 Hours
Concession Street	Western Limit	Maple Lane	24 Hours
John Pound Road	Broadway	Highway No. 3	24 Hours
North Street	Western Limit	Eastern Limit	24 Hours
Oxford/Simcoe Street	Broadway	Eastern Limit	24 Hours
Tillson Avenue	Simcoe Street	North Street	24 Hours
Vienna Road	Simcoe Street	Southern Limit	24 Hours

Schedule 14: Reduced Load Limit

HIGHWAY	FROM	то	PERMITTED TIME
Rokeby Road	Bell Mill Side Road	Southern Limit	24 Hours
Newell Road	Baldwin Street	Western Limit	24 Hours
Concession St. West	Broadway	Western Limit	24 Hours
Cranberry Road	North Street	Northern Limit	24 Hours

Schedule 15: School Bus Loading Zones

HIGHWAY	SIDE	PLACE	TIME OR DAY
Frances Street	South		Sept. 1-June 30 Mon-Fri 8-9am 3-4pm
Southridge Road	North	Southridge School	Anytime

Schedule 16: Pedestrian Crossovers

HIGHWAY	LOCATION
Broadway	25 m from South Side of Washington Grant to middle of crosswalk
Lisgar Avenue	At the intersection with Devonshire Avenue
Wilson Avenue	184 m from South Side of Dereham Drive to the centre of crosswalk
Broadway	Glendale Drive and Broadway intersection
Broadway	130 m South of Moose Street
Quarter Town Line	At the intersection with Glendale Drive
Quarter Town Line	At the intersection with South Ridge Road
Quarter Town Line	106 m South of Dereham Drive
Quarter Town Line	At the East leg of Veteran's Walkway
Tillson Avenue	At the intersection of Fourth Street

Schedule 17 (a): Higher Speed Limits

HIGHWAY	FROM	то	MAXIMUM RATE OF SPEED
Broadway (Hwy 19)	North Street	North Town Limit	60 km/hr
*Simcoe Street	Easterly Town Limit	400 m West of	60 km/hr
	-	Easterly Town Limit	
Vienna Road	Simcoe Street	South Town Limit	60 km/hr

Schedule 17 (b): Lower Speed Limits

HIGHWAY	FROM	то	LOWER RATE OF SPEED
Frances Street	144 m East of Tillson Avenue	45 m West of Kara Lane	40 km/hr
Glendale Drive	22 m South of Allen Street	35 m West of Victoria Street	40 km/hr
Hardy Avenue	Sanders Street	Lisgar Avenue	40 km/hr
Maple Lane	82 m South of Concession Street	150 m North of Brock Street East	40 km/hr
Quarter Town Line	6 m North of Fairway Hills Blvd	104 m North of Glendale Drive	40 km/hr Sept 1-June 30- When Flashing 8:00am- 8:45am, 11:30am-12:30pm, 2:45pm-3:30pm
Quarter Town Line	110 m North of Langrell Avenue	150 m North of North Town Limits	40 km/hr Sept 1-June 30- When Flashing 8:15am- 9:15am, 1:00-2:00pm, 3:15pm-4:00pm
Quarter Town Line	60 m South of Sanders Crescent	150 m North of Dereham Drive	40 km/hr Sept 1-June 30- When Flashing 8:15am-9:15am, 1:00pm-2:00pm, 3:15pm-4:00pm
Rolph Street	11 m North of Brock Street West	17 m South of Bear Street	40 km/hr
Southridge Road	Quarter Town Line	Dogwood Drive	40 km/hr
Tillson Avenue	1 m North of Brock Street East	Concession Street	40 km/hr
Wilson Avenue	Baldwin Street	Charlotte Avenue	40 km/hr

Schedule 18: Agreement with Owner of Roadway Regarding Fire Routes

By-law THIS AGREEMENT made in duplicate this Day of	_, 2001
BETWEEN:	
THE CORPORATION OF THE TOWN OF TILLSONBURG	
Here in after called "Town" of the FIRST PART.	
AND:	
hereinafter called the "Owner" of the SECOND PART.	

WHEREAS the Owner is the registered owner of the lands and premises in the Town of Tillsonburg known for municipal purposes as upon which have been laid out certain private roadways identified in the schedule hereto which the Owner had requested be designated and administered by the Town as fire routes pursuant to section 210(52) of The Municipal Act. R.S.O. 1990, c.M.45.

NOW THEREFORE THIS AGREEMENT WITNESSETH that for good and valuable consideration now paid by the Town to the Owner, the receipt and sufficiency of which is hereby acknowledged by the Owner:

1. The Owner consents during the term of this agreement to the designation by the Town of the private roadways identified in the schedule hereto as fire routes pursuant to section 210 (52) of the Municipal Act, R.S.O. 1990, c. M.45, and to the full and free administration and enforcement with respect to such private roadways of by-laws pertaining to the fire routes including, but without restricting the generality of the foregoing, the right of free and unhindered entry and re-entry at all times upon the Owner's lands and premises by the Town's employees, servants and agents and by municipal by-law enforcement officers.

Constables and Officers appointed for the carrying out of the provisions of The Highway Traffic Act for the purposes of erecting, maintaining and removing official signs, prohibiting parking, and ticketing, removing and impounding vehicles parked or left along the fire routes.

- 2. The Owner covenants and agrees:
 - a) that the Town shall be responsible for initially erecting official signs and standards for which the Owner shall pay to the Town \$_____at the time of application and the material and labour costs of the Town of erecting official signs and standards in accordance with its Municipal Maintenance

Management System;

- b) that once official signs are erected, the Owner shall be responsible for their maintenance at his expense in accordance with the standards of the Town;
- c) that the Town shall have the right to remove or re- erect official signs;
- d) that the Town shall have the right to remove any signs which may conflict or may be confused with official signs;
- e) that the Owner shall not permit anything to be done which obstructs the plain view of any official sign by the driver of a vehicle along afire route;
- f) the Owner shall at all times keep the fire route in good repair, free and clear of any obstruction, excavation, object or thing likely to hinder, obstruct or interfere with the movement of a fire truck or emergency vehicle along the fire route.
- 3. The Owner releases the Town from all manner of debts, claims, demands, causes of action or suits which the Owner may now or hereafter have against the Town, its employees, servants or agents in respect of any matter contained in or arising from this agreement.
- 4. The Owner agrees that this agreement shall continue in full force and effect from the date Hereof until terminated by the Town upon one month's prior written notice delivered personally or sent by First Class Mail to the Owner at his last known address.
- 5. This agreement shall inure to the benefit of and be binding upon the Town and the Owner, and their respective heirs, executors, administrators, successors, and assigns, as the case maybe.
 - IN WITNESS WHEREOF the Owner has here unto set his hand and seal or affixed its corporate seal attested to by the hands of its proper officers duly authorized in that behalf, as the case may be.

SIGNED, SEALED AND DELIVERED

In the presence of

Schedule 19: Accessible Parking Spaces

HIGHWAY	SIDE	LOCATION
Broadway	East	Ninth & Tenth space North of Oxford
Broadway	East	Eighth & Ninth space North of Brock Street East
Broadway	East	Twelfth & Thirteenth space North of Ridout East
Broadway	East	Sixth & Seventh space North of Washington Grand Ave
Broadway	West	Seventh & Eighth space North of Baldwin Street
Broadway	West	Seventh & Eighth space North of Brock Street West Street
Brock St. W.	North	First space West of Broadway
Brock St. W.	North	First space East of Bidwell Street
Brock St. W.	North	West of Bidwell Street
Brock St. E.	North	Second space at 10 Brock St E.
Brock St. E.	South	First space east of Broadway
Harvey Street	East	103.3 m North of Brock Street East to 115.6 m North of Brock Street East
Ridout St. W.	North	First space West of Broadway
Ridout St. E.	South	First space East of Broadway
Rolph St.	East	50.8 m North of Venison Street West to 58 m North of Venison St. W.
Washington Grand Avenue	South	First space West of Broadway

Parking Lots

PARKING LOT	LOCATION
Community Centre	First six spaces East of Senior Citizen's Entrance – North side of One-Way access
Community Centre	First six spaces north of the East Entrance off Memorial Arena Parking Lot
Community Centre	Three Spaces West of swimming pool – East of Hardy Avenue
Community Centre	Three spaces East Entrance off Memorial Arena Parking Lot
Community Centre	Two spaces West of Hardy Ave – Skate Park parking lot

PARKING LOT	LOCATION	
Community Centre	Three spaces East of Senior Citizen's Entrance at the easterly	
	limit of South Side of the One Way access	
Fire Hall Parking Lot	First space North of Fire Hall	
OPP Lot	First space East of Main Entrance	
Lot 1A	Four spaces – South/West corner of lot	
Lot 2A	Two spaces on North West Entrance, 2 spaces North East	
	Entrance, 1 space North East corner, 1 space South East	
	corner, 2 spaces West side of Parking Lot	
Lot 3A	Two spaces – North East corner of lot	
Lot 3A	Three spaces – North West corner of lot	
Lot 4A	Two spaces – North East corner of lot	
Lot 5A	Two spaces – North side (15 Oxford St)	
Lot 6A	Eight spaces – South of Canadian Tire Store	
Lot 7A	Eight spaces – East of 200 Broadway (Tillsonburg Town Centre)	
Lot 8A	Four spaces – East side of lot	
Lot 9A	Five spaces North West corner of lot	
Lot 10A	Three spaces – South side of lot	
Lot 11A	One space north side 4 th space east of 15 Oxford St.	
Lot 11A	One space – North side – 1 st space East of sidewalk to Park Entrance	
Lot 1B	First space East end of the North lane	
Lot 1B	First space South East of Bidwell Street (St. Paul's)	
Lot 1B	One space – North West corner of lot	
Lot 2B	First space North East of Bidwell Street	
Lot 2B	Three spaces North West corner of lot	
Lot 3B	Two spaces South East corner of lot	
Lot 3B	Two spaces North of 40 Baldwin Street	
Lot 4B	First space – South East corner of Lot	
Lot 4B	Two spaces – South of 36 Bidwell Street	
Lot 5B	Two spaces – South East corner of lot	
Lot 6B	Two spaces – North East corner of lot	

AND:

Schedule 20: Agreement with Owner of Private Parking Lot Regarding Prohibited Parking

By-law 2103	
THIS AGREEMENT made in duplicate this Day of	, 2001
BETWEEN:	
THE CORPORATION OF THE TOWN OF TILLSONBURG	
Here in after called "Town" of the FIRST PART.	

hereinafter called the "'Owner" of the SECOND PART.

WHEREAS the Owner is the registered owner of the lands and premises in the Town of Tillsonburg known for municipal purposes as upon which have been laid out certain private parking lots identified in the schedule hereto which the Owner had requested be designated and administered by the Town as prohibited parking pursuant to section 210(131) of The Municipal Act. R.S.O. 1990, c.M.45.

NOW THEREFORE THIS AGREEMENT WITNESSETH that for good and valuable consideration now paid by the Town to the Owner, the receipt and sufficiency of which is hereby acknowledged by the Owner:

1. The Owner consents during the term of this agreement to the designation by the Town of the private parking lots identified in the schedule hereto as prohibited parking pursuant to section 210 (131) of the Municipal Act, R.S.O. 1990, c. M.45. and to the full and free administration and enforcement with respect to such private parking lots of by-laws pertaining to the parking lot including, but without restricting the generality of the foregoing, the right of free and unhindered entry and re-entry at all times upon the Owner's lands and premises by the Town's employees, servants and agents and by municipal by-law enforcement officers.

Constables and Officers appointed for the carrying out of the provisions of the *Highway Traffic Act* for the purposes of erecting, maintaining and removing official signs, prohibiting parking, and ticketing, removing and impounding vehicles parked or left along the fire routes.

- 2 The Owner covenants and agrees:
 - a) that the Town shall be responsible for initially erecting official signs and standards for which the Owner shall pay to the Town \$ at the time of

application and the material and labour costs of the Town of erecting official signs and standards in accordance with its Municipal Maintenance Management System:

- b) that once official signs are erected, the Owner shall be responsible for their maintenance at his expense in accordance with the standards of the Town:
- c) that the Town shall have the right to remove or re-erect official signs;
- d) that the Town shall have the right to remove any signs which may conflict or may be confused with official signs;
- e) that the Owner shall not permit anything to be done which obstructs the plain view of any official sign by the driver of a vehicle in the parking lot;
- 2. The Owner releases the Town from all manner of debts, claims, demands, causes of action or suits which the Owner may now or hereafter have against the Town, its employees, servants or agents in respect of any matter contained in or arising from this agreement.
- The Owner agrees that this agreement shall continue in full force and effect from the date Hereof until terminated by the Town upon one month's prior written notice delivered personally or sent by First Class Mail to the Owner at his last known address.
- 4. This agreement shall inure to the benefit of and be binding upon the Town and the Owner and their respective heirs, executors, administrators, successors, and assigns, as the case maybe.

IN WITNESS WHEREOF the Owner has here unto set his hand and seal or affixed its corporate seal attested to by the hands of its proper officers duly authorized in that behalf, as the case may be.

SIGNED, SEALED AND DELIVERED In the presence of

Schedule 21: Parking Permit Fee

The monthly fee per vehicle is \$50.00 a month.

Schedule 22: Designated On-Street Parking

HIGHWAY	SIDE	LOCATION	TIME OR DAYS
London Street East		London Street East Roll No. 020 020 3260 0000	Anytime
		PIN - 000370103	
Washington Grand		2 Parking Spaces adjacent to 71 Washington Grand Avenue Roll No. 040 040 443000000 PIN - 00033 0045	Anytime

Schedule 23: No Heavy Trucks

HIGHWAY	SIDE	FROM	то	TIME OF DAY	COMMENTS
Newell Road			Baldwin Street	All Day	
	Directions	Limit			
Baldwin Street	Both	Quarter Town	Broadway	All Day	
	Directions	Line			
Quarter Town	Both	Baldwin	Broadway/Highway 19	All Day	
Line	Directions	Street			

Schedule 24: Community Safety Zone

HIGHWAY	FROM	то	TIME OR DAYS
Wilson Avenue	Baldwin Street	Charlotte Avenue	Anytime

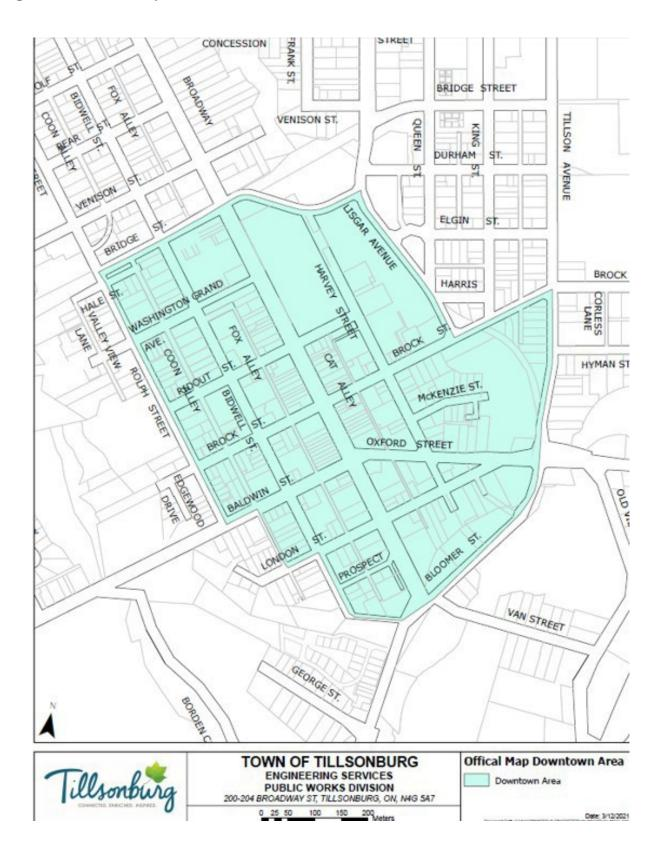
Schedule 25: Electric Vehicle Parking Space

PARKING LOT	LOCATION
Lot 5B	Two spaces North East corner of lot
Community Centre	Eleventh Space East Entrance of Memorial
	Arena Parking Lot

Figure 1: Parking Permit.



Figure 2: Official Map Downtown Area



Tillsonburg

dnb Concession St. W Concession St. E John Pound Rd Newell Rd. Mall Rd.

TOWN OF TILLSONBURG

ENGINEERING SERVICES PUBLIC WORKS DIVISION 200-204 BROADWAY ST, TILLSONBURG, ON, N4G 5A7

Figure 3: Official Map Heavy Truck Routes

Official Map Heavy Truck

Heavy Truck Routes
Roads
Tillsonburg Limits

Routes

Figure 4: Official Map Reduced Load

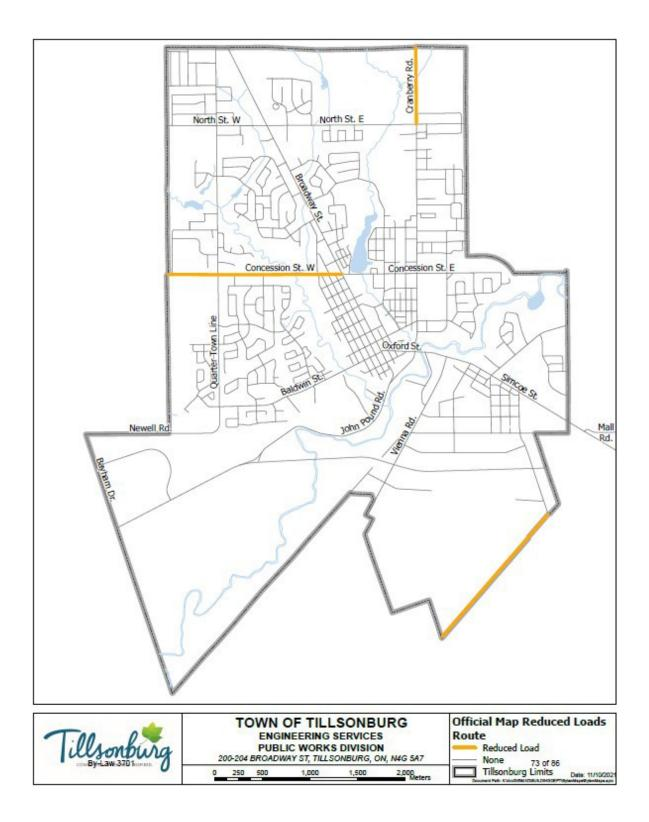


Figure 5: Official Sign Fire Route



Figure 6: Official Sign Accessible Person's



Figure 7: Official Map Municipal Parking Lot

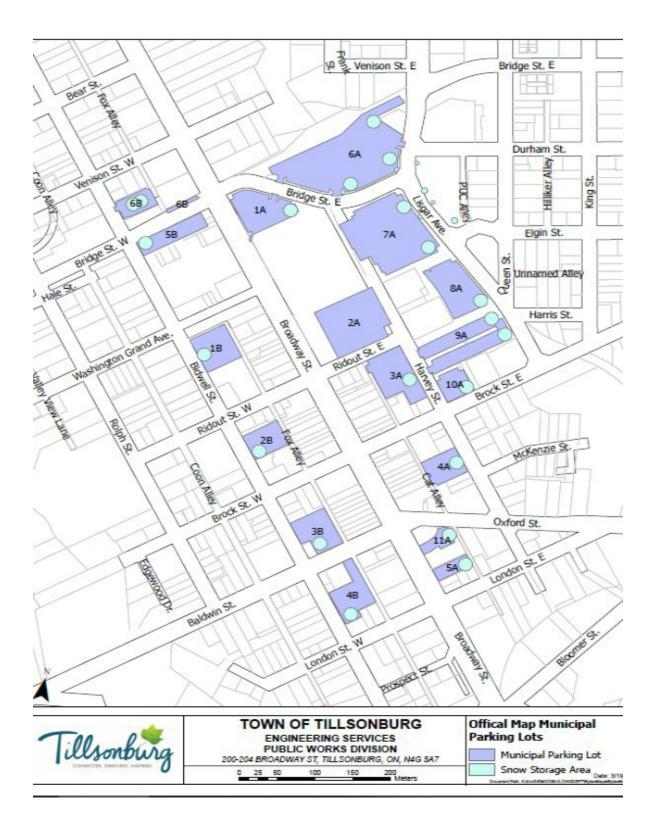


Figure 8: Official Sign 2 Hour Parking



Figure 9: Official Sign No Overnight Parking 2:00 a.m. to 6:00 a.m.



Figure 10: Official Sign No Parking – Emergency Vehicle Parking Only



Figure 11: Official Sign School Bus Loading Zone



Figure 12: Official Sign No Parking – Loading Zone



Figure 13: Official Sign No Stopping



Figure 14: Official Sign Horse and Buggy Parking Only

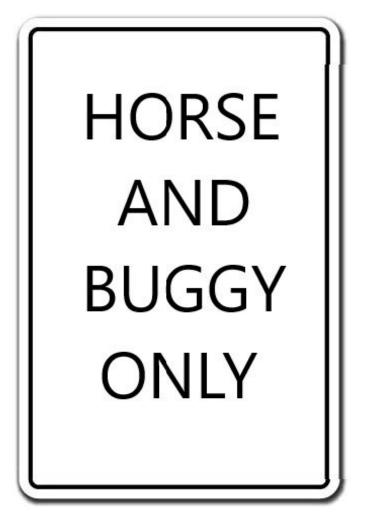


Figure 15: Official Sign Bus Stop



Figure 16: Community Safety Zone Official Sign



Figure 17: Community Safety Zone Begins Sign



Figure 18: Community Safety Zone Ends Sign



Figure 19: Official Sign Electric Vehicle

